# Shoreline Habitat Assessment

Red Cedar Lake, Barron and Washburn County WDNR WBIC 2692900

Prepared by: Heather Wood, Lake Management Assistant

# **Table of Contents**

Overview	3
Protocol	
Habitat Improvement Potential Ranking Parameters	3
Lake-wide Summary	4
Potential Rankings by Parcel	6
All Washburn County Parcels	7
High Potential Parcels- Barron County	26
Moderate Potential Parcels- Barron County	46
Low Potential Parcels- Barron County	82
No Potential Parcels- Barron County	134
Lake Management Best Practices (Healthy Lakes Initiative)	388
Example Parcels (Not From Red Cedar Lake)	391
Alphabetical Index of Parcel Numbers and Owners-Washburn Co	392
Alphabetical Index of Parcel Numbers and Owners-Barron Co	392

#### **Overview**

#### Protocol

The protocol used in this survey was developed by the Wisconsin Department of Natural Resources (WDNR) as a way to evaluate shoreline habitat. This survey is intended to provide management recommendations to individual property owners based on the evaluation of their property. This protocol involves photographing each parcel from the lake which is then matched to land use information about the riparian zone. For this survey, the riparian zone is defined as the strip of land, along the shore, from the high water level back 35 feet. The information collected includes ground cover type. Additional land use information includes the number of human structures in the riparian zone and various other runoff concerns. This protocol also assesses the amount of coarse woody habitat present in the lake. However this is done for the entire lake instead of for each individual parcel. Coarse woody habitat provides habitat for fish, birds, and numerous other types of wildlife as well in addition to providing some protecting from bank erosion. This protocol defines woody debris as wood in no deeper than 2 feet of water that is at least 4 inches in diameter, at the widest point, and at least 5 feet long.

#### Habitat Improvement Potential Ranking Parameters

The potential rankings that accompany each parcel evaluation were developed by LEAPS in order to determine the needs of each lake that the survey is conducted on with concern to the projects that could realistically be completely on each parcel. The parameters used to determine the potential were considered to be those that would have the biggest impact on rainwater runoff and habitat quality. This includes percentage of canopy cover, as well as the percentage of undisturbed vegetation and a summed percentage of ground covered by manicured lawn, impervious surfaces, and easily eroded surfaces such as exposed soil or shredded vegetation such as pine needles, loose leaves, small branches, etc. also known as duff. Additional consideration was given to the number of buildings present in the riparian zone and the presence or absence of lawns that sloped directly to the lake. For each factor that was considered, there are value ranges assigned to each parameter which determine the color to be assigned, the value ranges can be seen below in table 1. Values that fall within the red range are worth 2 points, values in the yellow range are worth 1 point, and values in the white range are not given any points. The points are then summed and the properties sorted based on the point range for the entire lake.

Table 1: Value ranges for color assignments of each parameter of concern.

Parameter	Red range (2 points)	Yellow Range (1 Point)	White (No points)
Percent canopy cover	0-33%	34-66%	>66%
Percent shrub and herbaceous (undisturbed)	0-33%	34-66%	>66%
Percent lawn, impervious, and other surfaces	>66%	34-66%	0-33%
Number of buildings and other human structures	>1	1	0
Presence/ Absence of lawn or soil sloping to lake	N/A	1 (Present)	0 (Absent)
Presence/Absence of bare soil	1 (Present)	N/A	0 (Absent)
Presence/Absence of sand deposits	N/A	1 (Present)	0 (Absent)

#### Lake-wide Summary

To establish potential rankings for this lake, it was important to consider the entire lake. The maximum possible score was 16 points, but the highest scoring parcel only scored 8 points. From here, four levels of concern were established: red, orange, yellow, and white. These colors correspond to the potential of concern red properties are of high concern, orange are moderate, yellow is low, and white parcels are of almost no concern. Table 2 and Figure 1 summarize the survey results for the entire lake.

Table 2: Score ranges and potential rankings for the 361 parcels surrounding Red Cedar Lake.

Color	Overall Score	Potential	Number of Parcels
Red	6-8 Points	High	19
Orange	4-5 Points	Moderate	35
Yellow	2-3 Points	Low	51
White	0-1 Point	No Concern	255

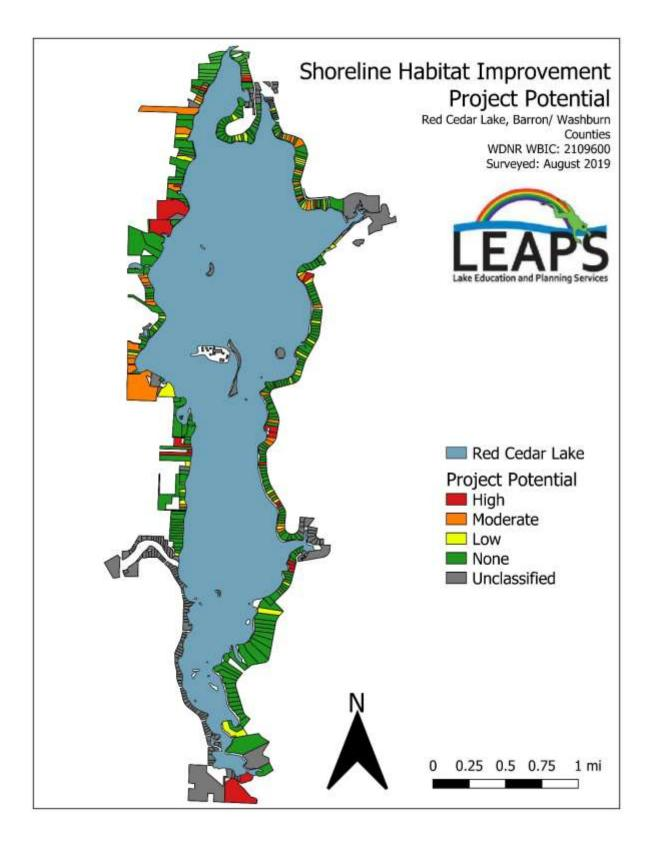


Figure 1: Shoreline Habitat Assessment Survey Results

## **Potential Rankings by Parcel**

The following pages are the summarized evaluations of each parcel. This will include the numbers used to determine the overall score as well as a photograph (for High, Moderate, and Low potential properties), and management recommendations for each parcel. Photos are intended to provide reference for individual property owners. These have been matched to the correct properties to our best knowledge. It is important to note that while ranking each parcel ONLY the 35-ft along the shoreline was considered. The photos were not used to assess properties and can be misleading for certain parameters, particularly canopy cover. For example, some parcels appear mostly shaded, but only have 15% canopy cover. This is likely because the assessment only considered 35-ft back and the canopy cover started beyond that mark. Additionally, there are other considerations such as camera angle, time of day, etc. All evaluations were done in the field to prevent any misdirection that would have been caused by using photos to assess the properties.

The management recommendations are explained, in more detail, in the section following the rankings. Generally speaking, there are very few recommendations for properties scoring under 3 points, so these have been marked with no potential ranking. Many of the low potential parcels would benefit from native plantings along the shore to act as a buffer zone. The high and moderate priorities would do well with rain gardens, rock infiltrations, as well as native plantings. These are all general patterns, but it is important to note that there is a good amount of variation between each parcel. To account for this, there are specific management recommendations for each parcel. The recommendations for each parcel are meant to give property owners an idea of some of inexpensive small-scale projects that would best suit the needs of their property. The projects suggested come primarily from the WDNR's Healthy Lakes Initiative which means most of them are eligible for grant funding through the WDNR.

This report includes the majority of parcels on Red Cedar Lake in both Barron and Washburn Counties. Some parcels are not accessible to be properly assessed, and a few are occasionally missed due to the limits of equipment. The parcels beginning at the mouth of the outlet channel and south will be included in the Hemlock Lake report.

## All Washburn County Parcels

## Arranged by potential and then parcel number

5427
5428
5429
5417
5419
5420
5421
5422
5423
5424
5430
5431
5432
5433
5434
5435
5437
COMMON AREA

Total Score: 7

Potential: High

Parameter	Property value	Point value
Percent canopy cover	30	2
Percent shrub and herbaceous (undisturbed)	30	2
Percent lawn, impervious, and other surfaces	70	2
Number of buildings and other human structures	1	1
Presence/ Absence of lawn or soil sloping to lake	0	0
Presence/Absence of bare soil deposits	0	0
Presence/ Absence of bare sand deposits	0	0

## Management Recommendations:

Increase native plant cover through rain gardens or expanding the shoreline buffer, and increase tree cover.



Total Score: 5

Potential: Moderate

Parameter	Property value	Point value
Percent canopy cover	30	2
Percent shrub and herbaceous (undisturbed)	40	1
Percent lawn, impervious, and other surfaces	60	1
Number of buildings and other human structures	1	1
Presence/ Absence of lawn or soil sloping to lake	0	0
Presence/Absence of bare soil deposits	0	0
Presence/ Absence of bare sand deposits	0	0

## Management Recommendations:

Increase canopy cover in native plant buffer along the shoreline.

No photo available

Total Score: 5

Potential: Moderate

Parameter	Property value	Point value
Percent canopy cover	30	2
Percent shrub and herbaceous (undisturbed)	40	1
Percent lawn, impervious, and other surfaces	60	1
Number of buildings and other human structures	1	1
Presence/ Absence of lawn or soil sloping to lake	0	0
Presence/Absence of bare soil deposits	0	0
Presence/ Absence of bare sand deposits	0	0

## Management Recommendations:

Increase canopy cover in native plant buffer along the shoreline.



Total Score: 0

Potential: None

Parameter	Property value	Point value
Percent canopy cover	100	0
Percent shrub and herbaceous (undisturbed)	100	0
Percent lawn, impervious, and other surfaces	0	0
Number of buildings and other human structures	0	0
Presence/ Absence of lawn or soil sloping to lake	0	0
Presence/Absence of bare soil deposits	0	0
Presence/ Absence of bare sand deposits	0	0

Management Recommendations:

Total Score: 0

Potential: None

Parameter	Property value	Point value
Percent canopy cover	100	0
Percent shrub and herbaceous (undisturbed)	100	0
Percent lawn, impervious, and other surfaces	0	0
Number of buildings and other human structures	0	0
Presence/ Absence of lawn or soil sloping to lake	0	0
Presence/Absence of bare soil deposits	0	0
Presence/ Absence of bare sand deposits	0	0

Management Recommendations:

Total Score: 0

Potential: None

Parameter	Property value	Point value
Percent canopy cover	100	0
Percent shrub and herbaceous (undisturbed)	95	0
Percent lawn, impervious, and other surfaces	5	0
Number of buildings and other human structures	0	0
Presence/ Absence of lawn or soil sloping to lake	0	0
Presence/Absence of bare soil deposits	0	0
Presence/ Absence of bare sand deposits	0	0

Management Recommendations:

Total Score: 0

Potential: None

Parameter	Property value	Point value
Percent canopy cover	100	0
Percent shrub and herbaceous (undisturbed)	95	0
Percent lawn, impervious, and other surfaces	5	0
Number of buildings and other human structures	0	0
Presence/ Absence of lawn or soil sloping to lake	0	0
Presence/Absence of bare soil deposits	0	0
Presence/ Absence of bare sand deposits	0	0

Management Recommendations:

Total Score: 0

Potential: None

Parameter	Property value	Point value
Percent canopy cover	100	0
Percent shrub and herbaceous (undisturbed)	95	0
Percent lawn, impervious, and other surfaces	5	0
Number of buildings and other human structures	0	0
Presence/ Absence of lawn or soil sloping to lake	0	0
Presence/Absence of bare soil deposits	0	0
Presence/ Absence of bare sand deposits	0	0

Management Recommendations:

Total Score: 0

Potential: None

Parameter	Property value	Point value
Percent canopy cover	95	0
Percent shrub and herbaceous (undisturbed)	95	0
Percent lawn, impervious, and other surfaces	5	0
Number of buildings and other human structures	0	0
Presence/ Absence of lawn or soil sloping to lake	0	0
Presence/Absence of bare soil deposits	0	0
Presence/ Absence of bare sand deposits	0	0

Management Recommendations:

Total Score: 0

Potential: None

Parameter	Property value	Point value
Percent canopy cover	100	0
Percent shrub and herbaceous (undisturbed)	100	0
Percent lawn, impervious, and other surfaces	0	0
Number of buildings and other human structures	0	0
Presence/ Absence of lawn or soil sloping to lake	0	0
Presence/Absence of bare soil deposits	0	0
Presence/ Absence of bare sand deposits	0	0

Management Recommendations:

Total Score: 0

Potential: None

Parameter	Property value	Point value
Percent canopy cover	95	0
Percent shrub and herbaceous (undisturbed)	90	0
Percent lawn, impervious, and other surfaces	10	0
Number of buildings and other human structures	0	0
Presence/ Absence of lawn or soil sloping to lake	0	0
Presence/Absence of bare soil deposits	0	0
Presence/ Absence of bare sand deposits	0	0

Management Recommendations:

Total Score: 0

Potential: None

Parameter	Property value	Point value
Percent canopy cover	100	0
Percent shrub and herbaceous (undisturbed)	95	0
Percent lawn, impervious, and other surfaces	5	0
Number of buildings and other human structures	0	0
Presence/ Absence of lawn or soil sloping to lake	0	0
Presence/Absence of bare soil deposits	0	0
Presence/ Absence of bare sand deposits	0	0

Management Recommendations:

Total Score: 0

Potential: None

Parameter	Property value	Point value
Percent canopy cover	100	0
Percent shrub and herbaceous (undisturbed)	95	0
Percent lawn, impervious, and other surfaces	5	0
Number of buildings and other human structures	0	0
Presence/ Absence of lawn or soil sloping to lake	0	0
Presence/Absence of bare soil deposits	0	0
Presence/ Absence of bare sand deposits	0	0

Management Recommendations:

Total Score: 0

Potential: None

Parameter	Property value	Point value
Percent canopy cover	100	0
Percent shrub and herbaceous (undisturbed)	100	0
Percent lawn, impervious, and other surfaces	0	0
Number of buildings and other human structures	0	0
Presence/ Absence of lawn or soil sloping to lake	0	0
Presence/Absence of bare soil deposits	0	0
Presence/ Absence of bare sand deposits	0	0

Management Recommendations:

Total Score: 0

Potential: None

Parameter	Property value	Point value
Percent canopy cover	100	0
Percent shrub and herbaceous (undisturbed)	100	0
Percent lawn, impervious, and other surfaces	0	0
Number of buildings and other human structures	0	0
Presence/ Absence of lawn or soil sloping to lake	0	0
Presence/Absence of bare soil deposits	0	0
Presence/ Absence of bare sand deposits	0	0

Management Recommendations:

Total Score: 0

Potential: None

Parameter	Property value	Point value
Percent canopy cover	100	0
Percent shrub and herbaceous (undisturbed)	95	0
Percent lawn, impervious, and other surfaces	5	0
Number of buildings and other human structures	0	0
Presence/ Absence of lawn or soil sloping to lake	0	0
Presence/Absence of bare soil deposits	0	0
Presence/ Absence of bare sand deposits	0	0

Management Recommendations:

Total Score: 0

Potential: None

Parameter	Property value	Point value
Percent canopy cover	100	0
Percent shrub and herbaceous (undisturbed)	95	0
Percent lawn, impervious, and other surfaces	5	0
Number of buildings and other human structures	0	0
Presence/ Absence of lawn or soil sloping to lake	0	0
Presence/Absence of bare soil deposits	0	0
Presence/ Absence of bare sand deposits	0	0

Management Recommendations:

Parcel number: COMMON AREA

Total Score: 0

Potential: None

Parameter	Property value	Point value
Percent canopy cover	100	0
Percent shrub and herbaceous (undisturbed)	95	0
Percent lawn, impervious, and other surfaces	5	0
Number of buildings and other human structures	0	0
Presence/ Absence of lawn or soil sloping to lake	0	0
Presence/Absence of bare soil deposits	0	0
Presence/ Absence of bare sand deposits	0	0

Management Recommendations:

High Potential Parcels- Barron County

Parcel ID
010-0300-06-000
010-0300-39-000
010-1000-03-000
010-1000-20-000
010-1500-26-000
010-1500-28-000
010-1500-31-000
010-4001-38-000
010-4310-03-000
010-4355-29-000
010-4355-39-000
010-4355-54-000
010-4355-55-000
010-4405-04-000
010-4405-05-000
010-4405-06-000
010-4471-48-000
010-2700-23-000

Parcel number: 010-0300-06-000

Total Score: 8

Potential: High

Parameter	Property value	Point value
Percent canopy cover	15	2
Percent shrub and herbaceous (undisturbed)	10	2
Percent lawn, impervious, and other surfaces	90	2
Number of buildings and other human structures	1	1
Presence/ Absence of lawn or soil sloping to lake	1	1
Presence/Absence of bare soil deposits	0	0
Presence/ Absence of bare sand deposits	0	0

## Management Recommendations:

Install a native plant buffer along the shoreline and increase canopy cover with native trees.



Parcel number: 010-0300-39-000

Total Score: 7

Potential: High

Parameter	Property value	Point value
Percent canopy cover	40	1
Percent shrub and herbaceous (undisturbed)	10	2
Percent lawn, impervious, and other surfaces	90	2
Number of buildings and other human structures	1	1
Presence/ Absence of lawn or soil sloping to lake	1	1
Presence/Absence of bare soil deposits	0	0
Presence/ Absence of bare sand deposits	0	0

## Management Recommendations:

Install a native plant buffer along the shoreline and increase canopy cover with native trees.



Parcel number: 010-0300-45-000

Total Score: 7

Potential: High

Parameter	Property value	Point value
Percent canopy cover	60	1
Percent shrub and herbaceous (undisturbed)	25	2
Percent lawn, impervious, and other surfaces	75	2
Number of buildings and other human structures	0	0
Presence/ Absence of lawn or soil sloping to lake	0	0
Presence/Absence of bare soil deposits	1	2
Presence/ Absence of bare sand deposits	0	0

## Management Recommendations:

Cover bare soil patches with native plants to increase native plant cover.



Parcel number: 010-1000-03-000

Total Score: 7

Potential: High

Parameter	Property value	Point value
Percent canopy cover	20	2
Percent shrub and herbaceous (undisturbed)	25	2
Percent lawn, impervious, and other surfaces	75	2
Number of buildings and other human structures	0	0
Presence/ Absence of lawn or soil sloping to lake	1	1
Presence/Absence of bare soil deposits	0	0
Presence/ Absence of bare sand deposits	0	0

## Management Recommendations:

County boat landing- no projects feasible projects available for this parcel.



Parcel number: 010-100-20-000

Total Score: 6

Potential: High

Parameter	Property value	Point value
Percent canopy cover	20	2
Percent shrub and herbaceous (undisturbed)	15	2
Percent lawn, impervious, and other surfaces	85	2
Number of buildings and other human structures	0	0
Presence/ Absence of lawn or soil sloping to lake	0	0
Presence/Absence of bare soil deposits	0	0
Presence/ Absence of bare sand deposits	0	0

## Management Recommendations:

Increase a native plant cover along the shoreline and increase canopy cover with native trees.



Parcel number: 010-1500-26-000

Total Score: 7

Potential: High

Parameter	Property value	Point value
Percent canopy cover	15	2
Percent shrub and herbaceous (undisturbed)	10	2
Percent lawn, impervious, and other surfaces	90	2
Number of buildings and other human structures	1	1
Presence/ Absence of lawn or soil sloping to lake	0	0
Presence/Absence of bare soil deposits	0	0
Presence/ Absence of bare sand deposits	0	0

## Management Recommendations:

Increase a native plant cover along the shoreline and increase canopy cover with native trees.



Parcel number: 010-1500-28-000

Total Score: 7

Potential: High

Parameter	Property value	Point value
Percent canopy cover	15	2
Percent shrub and herbaceous (undisturbed)	10	2
Percent lawn, impervious, and other surfaces	90	2
Number of buildings and other human structures	1	1
Presence/ Absence of lawn or soil sloping to lake	0	0
Presence/Absence of bare soil deposits	0	0
Presence/ Absence of bare sand deposits	0	0

## Management Recommendations:

Increase native plant cover along the shoreline and increase canopy cover with native trees.



Parcel number: 010-1500-31-000

Total Score: 6

Potential: High

Parameter	Property value	Point value
Percent canopy cover	60	1
Percent shrub and herbaceous (undisturbed)	10	2
Percent lawn, impervious, and other surfaces	90	2
Number of buildings and other human structures	0	0
Presence/ Absence of lawn or soil sloping to lake	1	1
Presence/Absence of bare soil deposits	0	0
Presence/ Absence of bare sand deposits	0	0

## Management Recommendations:

Install a native plant buffer along the shoreline.



Parcel number: 010-2700-23-000

Total Score: 6

Potential: High

Parameter	Property value	Point value
Percent canopy cover	95	0
Percent shrub and herbaceous (undisturbed)	30	2
Percent lawn, impervious, and other surfaces	70	2
Number of buildings and other human structures	2	2
Presence/ Absence of lawn or soil sloping to lake	0	0
Presence/Absence of bare soil deposits	0	0
Presence/ Absence of bare sand deposits	0	0

## Management Recommendations:

Install a native plant buffer along the shoreline.



Parcel number: 010-4001-38-000

Total Score: 6

Potential: High

Parameter	Property value	Point value
Percent canopy cover	50	1
Percent shrub and herbaceous (undisturbed)	30	2
Percent lawn, impervious, and other surfaces	70	2
Number of buildings and other human structures	1	1
Presence/ Absence of lawn or soil sloping to lake	0	0
Presence/Absence of bare soil deposits	0	0
Presence/ Absence of bare sand deposits	0	0

## Management Recommendations:

Install a native plant buffer along the shoreline and increase canopy cover with native trees.



Parcel number: 010-4310-03-000

Total Score: 7

Potential: High

Parameter	Property value	Point value
Percent canopy cover	40	1
Percent shrub and herbaceous (undisturbed)	15	2
Percent lawn, impervious, and other surfaces	85	2
Number of buildings and other human structures	1	1
Presence/ Absence of lawn or soil sloping to lake	1	1
Presence/Absence of bare soil deposits	0	0
Presence/ Absence of bare sand deposits	0	0

## Management Recommendations:

Install a native plant buffer along the shoreline and increase canopy cover with native trees.



Parcel number: 010-4355-29-000

Total Score: 6

Potential: High

Parameter	Property value	Point value
Percent canopy cover	25	2
Percent shrub and herbaceous (undisturbed)	30	2
Percent lawn, impervious, and other surfaces	70	2
Number of buildings and other human structures	0	0
Presence/ Absence of lawn or soil sloping to lake	0	0
Presence/Absence of bare soil deposits	0	0
Presence/ Absence of bare sand deposits	0	0

#### Management Recommendations:

Loch Lomond boat landing- no feasible projects available.

<sup>\*</sup>No photo availble

Parcel number: 010-4355-39-000

Total Score: 6

Potential: High

Parameter	Property value	Point value
Percent canopy cover	100	0
Percent shrub and herbaceous (undisturbed)	15	2
Percent lawn, impervious, and other surfaces	85	2
Number of buildings and other human structures	0	0
Presence/ Absence of lawn or soil sloping to lake	0	0
Presence/Absence of bare soil deposits	1	2
Presence/ Absence of bare sand deposits	0	0

## Management Recommendations:

Cover bare soil patches with native plants to reduce erosion potential and increase native plant cover.



Parcel number: 010-4355-54-000

Total Score: 6

Potential: High

Parameter	Property value	Point value
Percent canopy cover	40	1
Percent shrub and herbaceous (undisturbed)	15	2
Percent lawn, impervious, and other surfaces	85	2
Number of buildings and other human structures	0	0
Presence/ Absence of lawn or soil sloping to lake	1	1
Presence/Absence of bare soil deposits	0	0
Presence/ Absence of bare sand deposits	0	0

## Management Recommendations:

Install a native plant buffer along the shoreline and increase canopy cover with native trees.



Parcel number: 010-4355-55-000

Total Score: 6

Potential: High

Parameter	Property value	Point value
Percent canopy cover	75	0
Percent shrub and herbaceous (undisturbed)	20	2
Percent lawn, impervious, and other surfaces	80	2
Number of buildings and other human structures	0	0
Presence/ Absence of lawn or soil sloping to lake	0	0
Presence/Absence of bare soil deposits	1	2
Presence/ Absence of bare sand deposits	0	0

## Management Recommendations:

Cover bare soil patches with native plants to reduce erosion potential and increase native plant cover.



Parcel number: 010-4405-04-000

Total Score: 6

Potential: High

Parameter	Property value	Point value
Percent canopy cover	80	0
Percent shrub and herbaceous (undisturbed)	20	2
Percent lawn, impervious, and other surfaces	80	2
Number of buildings and other human structures	0	0
Presence/ Absence of lawn or soil sloping to lake	0	0
Presence/Absence of bare soil deposits	1	2
Presence/ Absence of bare sand deposits	0	0

## Management Recommendations:

Cover bare soil patches with native plants to reduce erosion potential and increase native plant cover.



Parcel number: 010-4405-05-000

Total Score: 6

Potential: High

Parameter	Property value	Point value
Percent canopy cover	50	1
Percent shrub and herbaceous (undisturbed)	15	2
Percent lawn, impervious, and other surfaces	85	2
Number of buildings and other human structures	0	0
Presence/ Absence of lawn or soil sloping to lake	1	1
Presence/Absence of bare soil deposits	0	0
Presence/ Absence of bare sand deposits	0	0

## Management Recommendations:

Install a native plant buffer along the shoreline and increase canopy cover with native trees.



Parcel number: 010-4405-06-000

Total Score: 7
Potential: High

Parameter	Property value	Point value
Percent canopy cover	30	2
Percent shrub and herbaceous (undisturbed)	20	2
Percent lawn, impervious, and other surfaces	80	2
Number of buildings and other human structures	1	1
Presence/ Absence of lawn or soil sloping to lake	0	0
Presence/Absence of bare soil deposits	0	0
Presence/ Absence of bare sand deposits	0	0

#### Management Recommendations:

Divert roof runoff to a rock infiltration, increase native plant cover, and increase canopy cover with native trees



Parcel number: 010-4471-48-000

Total Score: 6

Potential: High

Parameter	Property value	Point value
Percent canopy cover	25	2
Percent shrub and herbaceous (undisturbed)	30	2
Percent lawn, impervious, and other surfaces	70	2
Number of buildings and other human structures	0	0
Presence/ Absence of lawn or soil sloping to lake	0	0
Presence/Absence of bare soil deposits	0	0
Presence/ Absence of bare sand deposits	0	0

## Management Recommendations:



# Moderate Potential Parcels- Barron County

Moderate i otentiai
010-0300-05-000
010-0300-09-000
010-0300-10-000
010-0300-12-000
010-0300-18-022
010-0300-32-000
010-1000-11-000
010-1000-13-000
010-1000-13-010
010-1000-18-000
010-1000-19-000
010-1000-24-000
010-1000-26-000
010-1000-29-000
010-1000-31-000
010-1100-22-000
010-1500-03-000
010-1500-07-000
010-1500-45-000
010-4001-04-000
010-4001-14-000
010-4001-20-000
010-4001-27-000
010-4001-34-000
010-4156-27-000
010-4156-29-000
010-4156-30-000
010-4310-13-000
010-4355-30-000
010-4355-31-000
010-4355-51-000
010-4355-62-000
010-4355-64-000
010-4471-37-000
010-4471-46-000

Parcel number: 010-0300-05-000

Total Score: 5

Potential: Moderate

Parameter	Property value	Point value
Percent canopy cover	20	2
Percent shrub and herbaceous (undisturbed)	60	1
Percent lawn, impervious, and other surfaces	40	1
Number of buildings and other human structures	1	1
Presence/ Absence of lawn or soil sloping to lake	0	0
Presence/Absence of bare soil deposits	0	0
Presence/ Absence bare sand deposits	0	0

## Management Recommendations:

Increase canopy cover with native trees.



Parcel number: 010-0300-09-000

Total Score: 4

Potential: Moderate

Parameter	Property value	Point value
Percent canopy cover	50	1
Percent shrub and herbaceous (undisturbed)	65	1
Percent lawn, impervious, and other surfaces	35	1
Number of buildings and other human structures	1	1
Presence/ Absence of lawn or soil sloping to lake	0	0
Presence/Absence of bare soil deposits	0	0
Presence/ Absence bare sand deposits	0	0

## Management Recommendations:

Divert runoff from building to a rock infiltration.



Parcel number: 010-0300-10-000

Total Score: 4

Potential: Moderate

Parameter	Property value	Point value
Percent canopy cover	95	0
Percent shrub and herbaceous (undisturbed)	20	2
Percent lawn, impervious, and other surfaces	80	2
Number of buildings and other human structures	0	0
Presence/ Absence of lawn or soil sloping to lake	0	0
Presence/Absence of bare soil deposits	0	0
Presence/ Absence bare sand deposits	0	0

## Management Recommendations:

Expand the native planting along the shoreline.



Parcel number: 010-0300-12-000

Total Score: 5

Potential: Moderate

Parameter	Property value	Point value
Percent canopy cover	70	0
Percent shrub and herbaceous (undisturbed)	20	2
Percent lawn, impervious, and other surfaces	80	2
Number of buildings and other human structures	0	0
Presence/ Absence of lawn or soil sloping to lake	1	1
Presence/Absence of bare soil deposits	0	0
Presence/ Absence bare sand deposits	0	0

## Management Recommendations:

Install a native plant buffer along the shoreline.



Parcel number: 010-0300-18-022

Total Score: 5

Potential: Moderate

Parameter	Property value	Point value
Percent canopy cover	0	2
Percent shrub and herbaceous (undisturbed)	40	1
Percent lawn, impervious, and other surfaces	60	1
Number of buildings and other human structures	1	1
Presence/ Absence of lawn or soil sloping to lake	0	0
Presence/Absence of bare soil deposits	0	0
Presence/ Absence bare sand deposits	0	0

## Management Recommendations:

#### Increase canopy cover with native trees



Parcel number: 010-0300-32-000

Total Score: 5

Potential: Moderate

Parameter	Property value	Point value
Percent canopy cover	50	1
Percent shrub and herbaceous (undisturbed)	25	2
Percent lawn, impervious, and other surfaces	75	2
Number of buildings and other human structures	0	0
Presence/ Absence of lawn or soil sloping to lake	0	0
Presence/Absence of bare soil deposits	0	0
Presence/ Absence bare sand deposits	0	0

## Management Recommendations:

Expand the native plant cover along the shoreline and increase canopy cover with native trees.



Parcel number: 010-1000-11-000

Total Score: 4

Potential: Moderate

Parameter	Property value	Point value
Percent canopy cover	90	0
Percent shrub and herbaceous (undisturbed)	30	2
Percent lawn, impervious, and other surfaces	70	2
Number of buildings and other human structures	0	0
Presence/ Absence of lawn or soil sloping to lake	0	0
Presence/Absence of bare soil deposits	0	0
Presence/ Absence bare sand deposits	0	0

## Management Recommendations:



Parcel number: 010-1000-13-000

Total Score: 4

Potential: Moderate

Parameter	Property value	Point value
Percent canopy cover	80	0
Percent shrub and herbaceous (undisturbed)	25	2
Percent lawn, impervious, and other surfaces	75	2
Number of buildings and other human structures	0	0
Presence/ Absence of lawn or soil sloping to lake	0	0
Presence/Absence of bare soil deposits	0	0
Presence/ Absence bare sand deposits	0	0

## Management Recommendations:



Parcel number: 010-1000-13-010

Total Score: 4

Potential: Moderate

Parameter	Property value	Point value
Percent canopy cover	90	0
Percent shrub and herbaceous (undisturbed)	15	2
Percent lawn, impervious, and other surfaces	85	2
Number of buildings and other human structures	0	0
Presence/ Absence of lawn or soil sloping to lake	0	0
Presence/Absence of bare soil deposits	0	0
Presence/ Absence bare sand deposits	0	0

## Management Recommendations:



Parcel number: 010-1000-18-000

Total Score: 4

Potential: Moderate

Parameter	Property value	Point value
Percent canopy cover	75	0
Percent shrub and herbaceous (undisturbed)	30	2
Percent lawn, impervious, and other surfaces	70	2
Number of buildings and other human structures	0	0
Presence/ Absence of lawn or soil sloping to lake	0	0
Presence/Absence of bare soil deposits	0	0
Presence/ Absence bare sand deposits	0	0

## Management Recommendations:



Parcel number: 010-1000-19-000

Total Score: 4

Potential: Moderate

Parameter	Property value	Point value
Percent canopy cover	0	2
Percent shrub and herbaceous (undisturbed)	45	1
Percent lawn, impervious, and other surfaces	55	1
Number of buildings and other human structures	0	0
Presence/ Absence of lawn or soil sloping to lake	0	0
Presence/Absence of bare soil deposits	0	0
Presence/ Absence bare sand deposits	0	0

## Management Recommendations:

Increase canopy cover with native trees.



Parcel number: 010-1000-24-000

Total Score: 4

Potential: Moderate

Parameter	Property value	Point value
Percent canopy cover	30	2
Percent shrub and herbaceous (undisturbed)	60	1
Percent lawn, impervious, and other surfaces	40	1
Number of buildings and other human structures	0	0
Presence/ Absence of lawn or soil sloping to lake	0	0
Presence/Absence of bare soil deposits	0	0
Presence/ Absence bare sand deposits	0	0

## Management Recommendations:

Increase canopy cover with native trees.



Parcel number: 010-1000-26-000

Total Score: 5

Potential: Moderate

Parameter	Property value	Point value
Percent canopy cover	60	1
Percent shrub and herbaceous (undisturbed)	40	1
Percent lawn, impervious, and other surfaces	60	1
Number of buildings and other human structures	4	2
Presence/ Absence of lawn or soil sloping to lake	0	0
Presence/Absence of bare soil deposits	0	0
Presence/ Absence bare sand deposits	0	0

## Management Recommendations:

Divert rainwater from buildings to a rock infiltration.



Parcel number: 010-1000-29-000

Total Score: 4

Potential: Moderate

Parameter	Property value	Point value
Percent canopy cover	30	2
Percent shrub and herbaceous (undisturbed)	60	1
Percent lawn, impervious, and other surfaces	40	1
Number of buildings and other human structures	0	0
Presence/ Absence of lawn or soil sloping to lake	0	0
Presence/Absence of bare soil deposits	0	0
Presence/ Absence bare sand deposits	0	0

## Management Recommendations:

Increase canopy cover with native trees.



Parcel number: 010-1000-31-000

Total Score: 4

Potential: Moderate

Parameter	Property value	Point value
Percent canopy cover	75	0
Percent shrub and herbaceous (undisturbed)	50	1
Percent lawn, impervious, and other surfaces	50	1
Number of buildings and other human structures	3	2
Presence/ Absence of lawn or soil sloping to lake	0	0
Presence/Absence of bare soil deposits	0	0
Presence/ Absence bare sand deposits	0	0

## Management Recommendations:

Divert rainwater from structures to a rock infiltration.



Parcel number: 010-1100-22-000

Total Score: 5

Potential: Moderate

Parameter	Property value	Point value
Percent canopy cover	70	0
Percent shrub and herbaceous (undisturbed)	30	2
Percent lawn, impervious, and other surfaces	70	2
Number of buildings and other human structures	1	1
Presence/ Absence of lawn or soil sloping to lake	0	0
Presence/Absence of bare soil deposits	0	0
Presence/ Absence bare sand deposits	0	0

#### Management Recommendations:

Increase native plant cover along the shoreline and divert rainwater from the structure to a rock infiltration.



Parcel number: 010-1500-03-000

Total Score: 5

Potential: Moderate

Parameter	Property value	Point value
Percent canopy cover	70	0
Percent shrub and herbaceous (undisturbed)	20	2
Percent lawn, impervious, and other surfaces	80	2
Number of buildings and other human structures	0	0
Presence/ Absence of lawn or soil sloping to lake	0	0
Presence/Absence of bare soil deposits	0	0
Presence/ Absence bare sand deposits	1	1

## Management Recommendations:



Parcel number: 010-1500-07-000

Total Score: 5

Potential: Moderate

Parameter	Property value	Point value
Percent canopy cover	15	2
Percent shrub and herbaceous (undisturbed)	60	1
Percent lawn, impervious, and other surfaces	40	1
Number of buildings and other human structures	1	1
Presence/ Absence of lawn or soil sloping to lake	0	0
Presence/Absence of bare soil deposits	0	0
Presence/ Absence bare sand deposits	0	0

## Management Recommendations:

Divert rainwater runoff to a rock infiltration.



Parcel number: 010-1500-45-000

Total Score: 5

Potential: Moderate

Parameter	Property value	Point value
Percent canopy cover	70	0
Percent shrub and herbaceous (undisturbed)	20	2
Percent lawn, impervious, and other surfaces	80	2
Number of buildings and other human structures	1	1
Presence/ Absence of lawn or soil sloping to lake	0	0
Presence/Absence of bare soil deposits	0	0
Presence/ Absence bare sand deposits	0	0

## Management Recommendations:



Parcel number: 010-4001-04-000

Total Score: 5

Potential: Moderate

Parameter	Property value	Point value
Percent canopy cover	40	1
Percent shrub and herbaceous (undisturbed)	25	2
Percent lawn, impervious, and other surfaces	75	2
Number of buildings and other human structures	0	0
Presence/ Absence of lawn or soil sloping to lake	0	0
Presence/Absence of bare soil deposits	0	0
Presence/ Absence bare sand deposits	0	0

#### Management Recommendations:

<sup>\*</sup>No photo available

Parcel number: 010-4001-14-000

Total Score: 4

Potential: Moderate

Parameter	Property value	Point value
Percent canopy cover	80	0
Percent shrub and herbaceous (undisturbed)	15	2
Percent lawn, impervious, and other surfaces	85	2
Number of buildings and other human structures	0	0
Presence/ Absence of lawn or soil sloping to lake	0	0
Presence/Absence of bare soil deposits	0	0
Presence/ Absence bare sand deposits	0	0

## Management Recommendations:



Parcel number: 010-4001-20-000

Total Score: 4

Potential: Moderate

Parameter	Property value	Point value
Percent canopy cover	100	0
Percent shrub and herbaceous (undisturbed)	25	2
Percent lawn, impervious, and other surfaces	75	2
Number of buildings and other human structures	0	0
Presence/ Absence of lawn or soil sloping to lake	0	0
Presence/Absence of bare soil deposits	0	0
Presence/ Absence bare sand deposits	0	0

## Management Recommendations:



Parcel number: 010-4001-27-000

Total Score: 5

Potential: Moderate

Parameter	Property value	Point value
Percent canopy cover	70	0
Percent shrub and herbaceous (undisturbed)	10	2
Percent lawn, impervious, and other surfaces	90	2
Number of buildings and other human structures	1	1
Presence/ Absence of lawn or soil sloping to lake	0	0
Presence/Absence of bare soil deposits	0	0
Presence/ Absence bare sand deposits	0	0

## Management Recommendations:



Parcel number: 010-4001-34-000

Total Score: 4

Potential: Moderate

Parameter	Property value	Point value
Percent canopy cover	50	1
Percent shrub and herbaceous (undisturbed)	60	1
Percent lawn, impervious, and other surfaces	40	1
Number of buildings and other human structures	0	0
Presence/ Absence of lawn or soil sloping to lake	1	1
Presence/Absence of bare soil deposits	0	0
Presence/ Absence bare sand deposits	0	0

## Management Recommendations:

Install a native plant buffer along the shoreline.



Parcel number: 010-4156-27-000

Total Score: 5

Potential: Moderate

Parameter	Property value	Point value
Percent canopy cover	75	0
Percent shrub and herbaceous (undisturbed)	30	2
Percent lawn, impervious, and other surfaces	70	2
Number of buildings and other human structures	1	1
Presence/ Absence of lawn or soil sloping to lake	0	0
Presence/Absence of bare soil deposits	0	0
Presence/ Absence bare sand deposits	0	0

## Management Recommendations:



Parcel number: 010-4156-29-000

Total Score: 4

Potential: Moderate

Parameter	Property value	Point value
Percent canopy cover	70	0
Percent shrub and herbaceous (undisturbed)	10	2
Percent lawn, impervious, and other surfaces	90	2
Number of buildings and other human structures	0	0
Presence/ Absence of lawn or soil sloping to lake	0	0
Presence/Absence of bare soil deposits	0	0
Presence/ Absence bare sand deposits	0	0

## Management Recommendations:



Parcel number: 010-4156-30-000

Total Score:

Potential: Moderate

Parameter	Property value	Point value
Percent canopy cover	50	1
Percent shrub and herbaceous (undisturbed)	45	1
Percent lawn, impervious, and other surfaces	55	1
Number of buildings and other human structures	0	0
Presence/ Absence of lawn or soil sloping to lake	0	0
Presence/Absence of bare soil deposits	1	2
Presence/ Absence bare sand deposits	0	0

## Management Recommendations:

Cover bare soil patches with native plants.



Parcel number: 010-4310-13-000

Total Score: 4

Potential: Moderate

Parameter	Property value	Point value
Percent canopy cover	50	1
Percent shrub and herbaceous (undisturbed)	95	0
Percent lawn, impervious, and other surfaces	5	0
Number of buildings and other human structures	0	0
Presence/ Absence of lawn or soil sloping to lake	0	0
Presence/Absence of bare soil deposits	1	2
Presence/ Absence bare sand deposits	1	1

# Management Recommendations:

Cover bare soil with native plants.



Parcel number: 010-4355-30-000

Total Score: 5

Potential: Moderate

Parameter	Property value	Point value
Percent canopy cover	90	0
Percent shrub and herbaceous (undisturbed)	15	2
Percent lawn, impervious, and other surfaces	85	2
Number of buildings and other human structures	0	0
Presence/ Absence of lawn or soil sloping to lake	1	1
Presence/Absence of bare soil deposits	0	0
Presence/ Absence bare sand deposits	0	0

## Management Recommendations:

Install a native plant buffer along the shoreline.



Parcel number: 010-4355-31-000

Total Score: 5

Potential: Moderate

Parameter	Property value	Point value
Percent canopy cover	65	1
Percent shrub and herbaceous (undisturbed)	10	2
Percent lawn, impervious, and other surfaces	90	2
Number of buildings and other human structures	0	0
Presence/ Absence of lawn or soil sloping to lake	0	0
Presence/Absence of bare soil deposits	0	0
Presence/ Absence bare sand deposits	0	0

### Management Recommendations:

<sup>\*</sup>No photo available

Parcel number: 010-4355-51-000


Total Score: 5

Potential: Moderate

Parameter	Property value	Point value
Percent canopy cover	25	2
Percent shrub and herbaceous (undisturbed)	50	1
Percent lawn, impervious, and other surfaces	50	1
Number of buildings and other human structures	0	0
Presence/ Absence of lawn or soil sloping to lake	1	1
Presence/Absence of bare soil deposits	0	0
Presence/ Absence bare sand deposits	0	0

## Management Recommendations:

Install a native plant buffer along the shoreline and increase canopy cover with native trees.



Parcel number: 010-4355-62-000

Total Score: 5

Potential: Moderate

Parameter	Property value	Point value
Percent canopy cover	90	0
Percent shrub and herbaceous (undisturbed)	20	2
Percent lawn, impervious, and other surfaces	80	2
Number of buildings and other human structures	0	0
Presence/ Absence of lawn or soil sloping to lake	1	1
Presence/Absence of bare soil deposits	0	0
Presence/ Absence bare sand deposits	0	0

## Management Recommendations:

Install a native plant buffer along the shoreline.



Parcel number: 010-4355-64-000

Total Score: 4

Potential: Moderate

Parameter	Property value	Point value
Percent canopy cover	70	0
Percent shrub and herbaceous (undisturbed)	25	2
Percent lawn, impervious, and other surfaces	75	2
Number of buildings and other human structures	0	0
Presence/ Absence of lawn or soil sloping to lake	0	0
Presence/Absence of bare soil deposits	0	0
Presence/ Absence bare sand deposits	0	0

## Management Recommendations:



Parcel number: 010-4471-37-000

Total Score: 5

Potential: Moderate

Parameter	Property value	Point value
Percent canopy cover	90	0
Percent shrub and herbaceous (undisturbed)	30	2
Percent lawn, impervious, and other surfaces	70	2
Number of buildings and other human structures	0	0
Presence/ Absence of lawn or soil sloping to lake	1	1
Presence/Absence of bare soil deposits	0	0
Presence/ Absence bare sand deposits	0	0

## Management Recommendations:

Install a native plant buffer along the shoreline.



Parcel number: 010-4471-46-000

Total Score: 5

Potential: Moderate

Parameter	Property value	Point value
Percent canopy cover	80	0
Percent shrub and herbaceous (undisturbed)	30	2
Percent lawn, impervious, and other surfaces	70	2
Number of buildings and other human structures	0	0
Presence/ Absence of lawn or soil sloping to lake	1	1
Presence/Absence of bare soil deposits	0	0
Presence/ Absence bare sand deposits	0	0

## Management Recommendations:

Install a native plant buffer along the shoreline.



Low Potential Parcels-Barron County

Low I otellial I are	eis- Darron County
010-0300-08-000	010-4405-11-000
010-0300-18-011	010-4471-06-000
010-0300-28-022	010-4471-13-000
010-1000-10-000	010-4471-16-000
010-1000-28-000	010-4471-22-000
010-1100-02-010	010-4471-23-000
010-1100-10-000	010-4471-26-000
010-1100-12-000	010-4538-16-000
010-1100-23-000	010-4538-17-000
010-1500-05-000	010-4538-18-000
010-1500-27-033	010-4538-30-000
010-1500-40-000	
010-1500-44-000	
010-1500-48-000	
010-2300-06-020	
010-2700-13-020	
010-0270-02-400	
010-3000-13-000	
010-4001-08-000	
010-4001-09-000	
010-4001-10-000	
010-4001-15-000	
010-4001-22-000	
010-4001-32-000	
010-4001-33-000	
010-4001-36-000	
010-4001-43-000	
010-4112-23-000	
010-4112-27-000	
010-4112-34-000	
010-4144-04-000	
010-4156-08-000	
010-4156-15-000	
010-4156-22-000	
010-4156-26-000	
010-4156-28-000	
010-4310-04-000	
010-4355-49-000	
010-4355-53-000	
010-4355-63-000	

Parcel number: 010-0300-08-000

Total Score: 2
Potential: Low

Parameter	Property value	Point value
Percent canopy cover	50	1
Percent shrub and herbaceous (undisturbed)	70	0
Percent lawn, impervious, and other surfaces	30	0
Number of buildings and other human structures	1	1
Presence/ Absence of lawn or soil sloping to lake	0	0
Presence/Absence of bare soil deposits	0	0
Presence/ Absence of bare sand deposits	0	0

## Management Recommendations:

Monitor for and remove invasive species.



Parcel number: 010-0300-18-011

Total Score: 2
Potential: Low

Parameter	Property value	Point value
Percent canopy cover	95	0
Percent shrub and herbaceous (undisturbed)	50	1
Percent lawn, impervious, and other surfaces	50	1
Number of buildings and other human structures	0	0
Presence/ Absence of lawn or soil sloping to lake	0	0
Presence/Absence of bare soil deposits	0	0
Presence/ Absence of bare sand deposits	0	0

## Management Recommendations:



Parcel number: 010-0300-28-022

Total Score: 3

Potential: Low

Parameter	Property value	Point value
Percent canopy cover	90	0
Percent shrub and herbaceous (undisturbed)	50	1
Percent lawn, impervious, and other surfaces	50	1
Number of buildings and other human structures	1	1
Presence/ Absence of lawn or soil sloping to lake	0	0
Presence/Absence of bare soil deposits	0	0
Presence/ Absence of bare sand deposits	0	0

## Management Recommendations:

### Monitor for and remove invasive species



Parcel number: 010-1000-10-000

Total Score: 2
Potential: Low

Parameter	Property value	Point value
Percent canopy cover	95	0
Percent shrub and herbaceous (undisturbed)	75	0
Percent lawn, impervious, and other surfaces	30	0
Number of buildings and other human structures	0	0
Presence/ Absence of lawn or soil sloping to lake	0	0
Presence/Absence of bare soil deposits	2	2
Presence/ Absence of bare sand deposits	0	0

## Management Recommendations:

Cover bare soil with native plants.



Parcel number: 010-1000-28-000

Total Score: 2
Potential: Low

Parameter	Property value	Point value
Percent canopy cover	75	0
Percent shrub and herbaceous (undisturbed)	50	1
Percent lawn, impervious, and other surfaces	50	1
Number of buildings and other human structures	0	0
Presence/ Absence of lawn or soil sloping to lake	0	0
Presence/Absence of bare soil deposits	0	0
Presence/ Absence of bare sand deposits	0	0

# Management Recommendations:



Parcel number: 010-1100-02-010

Total Score: 2
Potential: Low

Parameter	Property value	Point value
Percent canopy cover	50	1
Percent shrub and herbaceous (undisturbed)	80	0
Percent lawn, impervious, and other surfaces	20	0
Number of buildings and other human structures	1	1
Presence/ Absence of lawn or soil sloping to lake	0	0
Presence/Absence of bare soil deposits	0	0
Presence/ Absence of bare sand deposits	0	0

## Management Recommendations:

Monitor for and remove invasive species.



Parcel number: 010-1100-10-000

Total Score:

Potential: Low

Parameter	Property value	Point value
Percent canopy cover	50	1
Percent shrub and herbaceous (undisturbed)	80	0
Percent lawn, impervious, and other surfaces	20	0
Number of buildings and other human structures	1	1
Presence/ Absence of lawn or soil sloping to lake	0	0
Presence/Absence of bare soil deposits	0	0
Presence/ Absence of bare sand deposits	0	0

## Management Recommendations:

Monitor for and remove invasive species.



Parcel number: 010-1100-12-000

Total Score: 2
Potential: Low

Parameter	Property value	Point value
Percent canopy cover	80	0
Percent shrub and herbaceous (undisturbed)	40	1
Percent lawn, impervious, and other surfaces	60	1
Number of buildings and other human structures	0	0
Presence/ Absence of lawn or soil sloping to lake	0	0
Presence/Absence of bare soil deposits	0	0
Presence/ Absence of bare sand deposits	0	0

## Management Recommendations:



Parcel number: 010-1100-23-000

Total Score: 2
Potential: Low

Parameter	Property value	Point value
Percent canopy cover	100	0
Percent shrub and herbaceous (undisturbed)	80	0
Percent lawn, impervious, and other surfaces	20	0
Number of buildings and other human structures	0	0
Presence/ Absence of lawn or soil sloping to lake	0	0
Presence/Absence of bare soil deposits	1	2
Presence/ Absence of bare sand deposits	0	0

# Management Recommendations:

Cover bare soil with native plants.



Parcel number: 010-1500-05-000


Total Score: 3

Potential: Low

Parameter	Property value	Point value
Percent canopy cover	90	0
Percent shrub and herbaceous (undisturbed)	80	0
Percent lawn, impervious, and other surfaces	20	0
Number of buildings and other human structures	2	2
Presence/ Absence of lawn or soil sloping to lake	1	1
Presence/Absence of bare soil deposits	0	0
Presence/ Absence of bare sand deposits	0	0

## Management Recommendations:

Divert the rainwater runoff from the structures to a rock infiltration



Parcel number: 010-1500-27-033

Total Score: 2

Potential: Low

Parameter	Property value	Point value
Percent canopy cover	20	2
Percent shrub and herbaceous (undisturbed)	90	0
Percent lawn, impervious, and other surfaces	10	0
Number of buildings and other human structures	0	0
Presence/ Absence of lawn or soil sloping to lake	0	0
Presence/Absence of bare soil deposits	0	0
Presence/ Absence of bare sand deposits	0	0

## Management Recommendations:

Increase canopy cover with native trees.



Parcel number: 010-1500-43-000

Total Score: 2

Potential: Low

Parameter	Property value	Point value
Percent canopy cover	20	2
Percent shrub and herbaceous (undisturbed)	95	0
Percent lawn, impervious, and other surfaces	5	0
Number of buildings and other human structures	0	0
Presence/ Absence of lawn or soil sloping to lake	0	0
Presence/Absence of bare soil deposits	0	0
Presence/ Absence of bare sand deposits	0	0

## Management Recommendations:

Increase canopy cover with native trees.



Parcel number: 010-1500-44-000

Total Score: 3

Potential: Low

Parameter	Property value	Point value
Percent canopy cover	60	1
Percent shrub and herbaceous (undisturbed)	50	1
Percent lawn, impervious, and other surfaces	50	1
Number of buildings and other human structures	0	0
Presence/ Absence of lawn or soil sloping to lake	0	0
Presence/Absence of bare soil deposits	0	0
Presence/ Absence of bare sand deposits	0	0

### Management Recommendations:

Increase canopy cover and native planting along the shoreline.

<sup>\*</sup>No photo available

Parcel number: 010-1500-48-000

Total Score: 3

Potential: Low

Parameter	Property value	Point value
Percent canopy cover	95	0
Percent shrub and herbaceous (undisturbed)	60	1
Percent lawn, impervious, and other surfaces	40	1
Number of buildings and other human structures	1	1
Presence/ Absence of lawn or soil sloping to lake	0	0
Presence/Absence of bare soil deposits	0	0
Presence/ Absence of bare sand deposits	0	0

## Management Recommendations:

Monitor for and remove invasive species.



Parcel number: 010-2300-06-020

Total Score: 3

Potential: Low

Parameter	Property value	Point value
Percent canopy cover	80	0
Percent shrub and herbaceous (undisturbed)	50	1
Percent lawn, impervious, and other surfaces	50	1
Number of buildings and other human structures	0	0
Presence/ Absence of lawn or soil sloping to lake	1	1
Presence/Absence of bare soil deposits	0	0
Presence/ Absence of bare sand deposits	0	0

## Management Recommendations:

Install a native plant buffer along the shoreline.



Parcel number: 010-2700-13-020

Total Score: 2
Potential: Low

Parameter	Property value	Point value
Percent canopy cover	100	0
Percent shrub and herbaceous (undisturbed)	80	0
Percent lawn, impervious, and other surfaces	20	0
Number of buildings and other human structures	0	0
Presence/ Absence of lawn or soil sloping to lake	0	0
Presence/Absence of bare soil deposits	1	2
Presence/ Absence of bare sand deposits	0	0

## Management Recommendations:

Cover bare soil with native plants.



Parcel number: 010-2700-24-000

Total Score: 2
Potential: Low

Parameter	Property value	Point value
Percent canopy cover	95	0
Percent shrub and herbaceous (undisturbed)	90	0
Percent lawn, impervious, and other surfaces	10	0
Number of buildings and other human structures	1	1
Presence/ Absence of lawn or soil sloping to lake	1	1
Presence/Absence of bare soil deposits	0	0
Presence/ Absence of bare sand deposits	0	0

## Management Recommendations:

### Monitor for and remove invasive species



Parcel number: 010-3000-13-000

Total Score: 2

Potential: Low

Parameter	Property value	Point value
Percent canopy cover	70	0
Percent shrub and herbaceous (undisturbed)	60	1
Percent lawn, impervious, and other surfaces	40	1
Number of buildings and other human structures	0	0
Presence/ Absence of lawn or soil sloping to lake	0	0
Presence/Absence of bare soil deposits	0	0
Presence/ Absence of bare sand deposits	0	0

## Management Recommendations:

<sup>\*</sup>No photo available

Parcel number: 010-4001-08-000

Total Score: 2
Potential: Low

Parameter	Property value	Point value
Percent canopy cover	75	0
Percent shrub and herbaceous (undisturbed)	40	1
Percent lawn, impervious, and other surfaces	60	1
Number of buildings and other human structures	0	0
Presence/ Absence of lawn or soil sloping to lake	0	0
Presence/Absence of bare soil deposits	0	0
Presence/ Absence of bare sand deposits	0	0

# Management Recommendations:



Parcel number: 010-4001-09-000

Total Score: 3

Potential: Low

Parameter	Property value	Point value
Percent canopy cover	45	1
Percent shrub and herbaceous (undisturbed)	45	1
Percent lawn, impervious, and other surfaces	55	1
Number of buildings and other human structures	0	0
Presence/ Absence of lawn or soil sloping to lake	0	0
Presence/Absence of bare soil deposits	0	0
Presence/ Absence of bare sand deposits	0	0

## Management Recommendations:

Increase canopy and native plant cover along the shoreline.



Parcel number: 010-4001-10-000

Total Score: 2
Potential: Low

Parameter	Property value	Point value
Percent canopy cover	65	1
Percent shrub and herbaceous (undisturbed)	85	0
Percent lawn, impervious, and other surfaces	15	0
Number of buildings and other human structures	1	1
Presence/ Absence of lawn or soil sloping to lake	0	0
Presence/Absence of bare soil deposits	0	0
Presence/ Absence of bare sand deposits	0	0

## Management Recommendations:

Monitor for and remove invasive species.



Parcel number: 010-4001-15-000

Total Score:2

Potential: Low

Parameter	Property value	Point value
Percent canopy cover	70	0
Percent shrub and herbaceous (undisturbed)	50	1
Percent lawn, impervious, and other surfaces	50	1
Number of buildings and other human structures	0	0
Presence/ Absence of lawn or soil sloping to lake	0	0
Presence/Absence of bare soil deposits	0	0
Presence/ Absence of bare sand deposits	0	0

## Management Recommendations:



Parcel number: 010-4001-22-000

Total Score: 3

Potential: Low

Parameter	Property value	Point value
Percent canopy cover	90	0
Percent shrub and herbaceous (undisturbed)	50	1
Percent lawn, impervious, and other surfaces	50	1
Number of buildings and other human structures	1	1
Presence/ Absence of lawn or soil sloping to lake	0	0
Presence/Absence of bare soil deposits	0	0
Presence/ Absence of bare sand deposits	0	0

## Management Recommendations:

Monitor for and remove invasive species.



Parcel number: 010-4001-32-000

Total Score: 2
Potential: Low

Parameter	Property value	Point value
Percent canopy cover	90	0
Percent shrub and herbaceous (undisturbed)	45	1
Percent lawn, impervious, and other surfaces	55	1
Number of buildings and other human structures	0	0
Presence/ Absence of lawn or soil sloping to lake	0	0
Presence/Absence of bare soil deposits	0	0
Presence/ Absence of bare sand deposits	0	0

## Management Recommendations:



Parcel number: 010-4001-33-000

Total Score: 2
Potential: Low

Parameter	Property value	Point value
Percent canopy cover	95	0
Percent shrub and herbaceous (undisturbed)	75	0
Percent lawn, impervious, and other surfaces	25	0
Number of buildings and other human structures	0	0
Presence/ Absence of lawn or soil sloping to lake	0	0
Presence/Absence of bare soil deposits	1	2
Presence/ Absence of bare sand deposits	0	0

## Management Recommendations:

Cover bare soil with native plants.



Parcel number: 010-4401-36-000

Total Score: 3

Potential: Low

Parameter	Property value	Point value
Percent canopy cover	65	1
Percent shrub and herbaceous (undisturbed)	50	1
Percent lawn, impervious, and other surfaces	50	1
Number of buildings and other human structures	0	0
Presence/ Absence of lawn or soil sloping to lake	0	0
Presence/Absence of bare soil deposits	0	0
Presence/ Absence of bare sand deposits	0	0

## Management Recommendations:

Increase native plant cover along the shoreline.



Parcel number: 010-4001-43-000

Total Score: 3

Potential: Low

Parameter	Property value	Point value
Percent canopy cover	90	0
Percent shrub and herbaceous (undisturbed)	60	1
Percent lawn, impervious, and other surfaces	40	1
Number of buildings and other human structures	0	0
Presence/ Absence of lawn or soil sloping to lake	1	1
Presence/Absence of bare soil deposits	0	0
Presence/ Absence of bare sand deposits	0	0

## Management Recommendations:

Install a native plant buffer along the shoreline.



Parcel number: 010-4112-23-000

Total Score: 2

Potential: Low

Parameter	Property value	Point value
Percent canopy cover	100	0
Percent shrub and herbaceous (undisturbed)	90	0
Percent lawn, impervious, and other surfaces	10	0
Number of buildings and other human structures	0	0
Presence/ Absence of lawn or soil sloping to lake	0	0
Presence/Absence of bare soil deposits	1	2
Presence/ Absence of bare sand deposits	0	0

## Management Recommendations:

Cover bare soil with native plants.



Parcel number: 010-4112-27-000

Total Score: 2
Potential: Low

Parameter	Property value	Point value
Percent canopy cover	20	2
Percent shrub and herbaceous (undisturbed)	95	0
Percent lawn, impervious, and other surfaces	5	0
Number of buildings and other human structures	0	0
Presence/ Absence of lawn or soil sloping to lake	0	0
Presence/Absence of bare soil deposits	0	0
Presence/ Absence of bare sand deposits	0	0

## Management Recommendations:

Increase canopy cover with native trees.



Parcel number: 010-4112-34-000

Total Score: 2

Potential: Low

Parameter	Property value	Point value
Percent canopy cover	95	0
Percent shrub and herbaceous (undisturbed)	85	0
Percent lawn, impervious, and other surfaces	15	0
Number of buildings and other human structures	0	0
Presence/ Absence of lawn or soil sloping to lake	0	0
Presence/Absence of bare soil deposits	1	2
Presence/ Absence of bare sand deposits	0	0

#### Management Recommendations:

Cover bare soil with native plants.

<sup>\*</sup>No photo available

Parcel number: 010-4144-04-000

Total Score: 3

Potential: Low

Parameter	Property value	Point value
Percent canopy cover	80	0
Percent shrub and herbaceous (undisturbed)	50	1
Percent lawn, impervious, and other surfaces	50	1
Number of buildings and other human structures	1	1
Presence/ Absence of lawn or soil sloping to lake	0	0
Presence/Absence of bare soil deposits	0	0
Presence/ Absence of bare sand deposits	0	0

#### Management Recommendations:



Parcel number: 010-4156-08-000

Total Score: 3

Potential: Low

Parameter	Property value	Point value
Percent canopy cover	80	0
Percent shrub and herbaceous (undisturbed)	60	1
Percent lawn, impervious, and other surfaces	40	1
Number of buildings and other human structures	1	1
Presence/ Absence of lawn or soil sloping to lake	0	0
Presence/Absence of bare soil deposits	0	0
Presence/ Absence of bare sand deposits	0	0

## Management Recommendations:

Parcel number: 010-4156-15-000

Total Score: 3

Potential: Low

Parameter	Property value	Point value
Percent canopy cover	100	0
Percent shrub and herbaceous (undisturbed)	65	1
Percent lawn, impervious, and other surfaces	35	1
Number of buildings and other human structures	1	1
Presence/ Absence of lawn or soil sloping to lake	0	0
Presence/Absence of bare soil deposits	0	0
Presence/ Absence of bare sand deposits	0	0

## Management Recommendations:



Parcel number: 010-4156-22-000

Total Score: 2
Potential: Low

Parameter	Property value	Point value
Percent canopy cover	60	1
Percent shrub and herbaceous (undisturbed)	80	0
Percent lawn, impervious, and other surfaces	20	0
Number of buildings and other human structures	1	1
Presence/ Absence of lawn or soil sloping to lake	0	0
Presence/Absence of bare soil deposits	0	0
Presence/ Absence of bare sand deposits	0	0

## Management Recommendations:



Parcel number: 010-4156-26-000

Total Score: 2
Potential: Low

Parameter	Property value	Point value
Percent canopy cover	100	0
Percent shrub and herbaceous (undisturbed)	65	1
Percent lawn, impervious, and other surfaces	35	1
Number of buildings and other human structures	0	0
Presence/ Absence of lawn or soil sloping to lake	0	0
Presence/Absence of bare soil deposits	0	0
Presence/ Absence of bare sand deposits	0	0

## Management Recommendations:



Parcel number: 010-4156-28-000

Total Score: 3

Potential: Low

Parameter	Property value	Point value
Percent canopy cover	5	2
Percent shrub and herbaceous (undisturbed)	95	0
Percent lawn, impervious, and other surfaces	5	0
Number of buildings and other human structures	1	1
Presence/ Absence of lawn or soil sloping to lake	0	0
Presence/Absence of bare soil deposits	0	0
Presence/ Absence of bare sand deposits	0	0

## Management Recommendations:

<sup>\*</sup>No photo availbale

Parcel number: 010-4310-04-000

Total Score: 2
Potential: Low

Parameter	Property value	Point value
Percent canopy cover	95	0
Percent shrub and herbaceous (undisturbed)	50	1
Percent lawn, impervious, and other surfaces	50	1
Number of buildings and other human structures	0	0
Presence/ Absence of lawn or soil sloping to lake	0	0
Presence/Absence of bare soil deposits	0	0
Presence/ Absence of bare sand deposits	0	0

## Management Recommendations:

Increase native plant cover along the shoreline.



Parcel number: 010-4355-49-000

Total Score: 3

Potential: Low

Parameter	Property value	Point value
Percent canopy cover	35	1
Percent shrub and herbaceous (undisturbed)	40	1
Percent lawn, impervious, and other surfaces	60	1
Number of buildings and other human structures	0	0
Presence/ Absence of lawn or soil sloping to lake	0	0
Presence/Absence of bare soil deposits	0	0
Presence/ Absence of bare sand deposits	0	0

## Management Recommendations:

Increase canopy and native plant cover along the shoreline.



Parcel number: 010-4355-53-000

Total Score: 2
Potential: Low

Parameter	Property value	Point value
Percent canopy cover	90	0
Percent shrub and herbaceous (undisturbed)	50	1
Percent lawn, impervious, and other surfaces	50	1
Number of buildings and other human structures	0	0
Presence/ Absence of lawn or soil sloping to lake	0	0
Presence/Absence of bare soil deposits	0	0
Presence/ Absence of bare sand deposits	0	0

## Management Recommendations:

Increase native plant cover along the shoreline.



Parcel number: 010-4355-63-000

Total Score: 2
Potential: Low

Parameter	Property value	Point value
Percent canopy cover	75	0
Percent shrub and herbaceous (undisturbed)	50	1
Percent lawn, impervious, and other surfaces	50	1
Number of buildings and other human structures	0	0
Presence/ Absence of lawn or soil sloping to lake	0	0
Presence/Absence of bare soil deposits	0	0
Presence/ Absence of bare sand deposits	0	0

## Management Recommendations:

Increase native plant cover along the shoreline.



Parcel number: 010-4405-11-000

Total Score: 2

Potential: Low

Parameter	Property value	Point value
Percent canopy cover	25	2
Percent shrub and herbaceous (undisturbed)	95	0
Percent lawn, impervious, and other surfaces	5	0
Number of buildings and other human structures	0	0
Presence/ Absence of lawn or soil sloping to lake	0	0
Presence/Absence of bare soil deposits	0	0
Presence/ Absence of bare sand deposits	0	0

#### Management Recommendations:

<sup>\*</sup>No photo available

Parcel number: 010-4471-06-000

Total Score: 3

Potential: Low

Parameter	Property value	Point value
Percent canopy cover	60	1
Percent shrub and herbaceous (undisturbed)	90	0
Percent lawn, impervious, and other surfaces	10	0
Number of buildings and other human structures	0	0
Presence/ Absence of lawn or soil sloping to lake	0	0
Presence/Absence of bare soil deposits	1	2
Presence/ Absence of bare sand deposits	0	0

## Management Recommendations:

Cover bare soil with native plants.



Parcel number: 010-4471-13-000

Total Score: 2

Potential: Low

Parameter	Property value	Point value
Percent canopy cover	95	0
Percent shrub and herbaceous (undisturbed)	55	1
Percent lawn, impervious, and other surfaces	45	1
Number of buildings and other human structures	0	0
Presence/ Absence of lawn or soil sloping to lake	0	0
Presence/Absence of bare soil deposits	0	0
Presence/ Absence of bare sand deposits	0	0

## Management Recommendations:

Increase native plant cover along the shoreline.



Parcel number: 010-4471-16-000

Total Score: 3

Potential: Low

Parameter	Property value	Point value
Percent canopy cover	60	1
Percent shrub and herbaceous (undisturbed)	55	1
Percent lawn, impervious, and other surfaces	45	1
Number of buildings and other human structures	0	0
Presence/ Absence of lawn or soil sloping to lake	0	0
Presence/Absence of bare soil deposits	0	0
Presence/ Absence of bare sand deposits	0	0

## Management Recommendations:

Increase canopy and native plant cover along the shoreline.



Parcel number: 010-4471-22-000

Total Score: 2

Potential: Low

Parameter	Property value	Point value
Percent canopy cover	60	1
Percent shrub and herbaceous (undisturbed)	70	0
Percent lawn, impervious, and other surfaces	30	0
Number of buildings and other human structures	1	1
Presence/ Absence of lawn or soil sloping to lake	0	0
Presence/Absence of bare soil deposits	0	0
Presence/ Absence of bare sand deposits	0	0

## Management Recommendations:



Parcel number: 010-4471-23-000

Total Score: 2
Potential: Low

Parameter	Property value	Point value
Percent canopy cover	90	0
Percent shrub and herbaceous (undisturbed)	7	0
Percent lawn, impervious, and other surfaces	25	0
Number of buildings and other human structures	1	1
Presence/ Absence of lawn or soil sloping to lake	1	1
Presence/Absence of bare soil deposits	0	0
Presence/ Absence of bare sand deposits	0	0

## Management Recommendations:

Install a native plant buffer along the shoreline.



Parcel number: 010-4471-26-000

Total Score: 2
Potential: Low

Parameter	Property value	Point value
Percent canopy cover	95	0
Percent shrub and herbaceous (undisturbed)	50	1
Percent lawn, impervious, and other surfaces	50	1
Number of buildings and other human structures	0	0
Presence/ Absence of lawn or soil sloping to lake	0	0
Presence/Absence of bare soil deposits	0	0
Presence/ Absence of bare sand deposits	0	0

## Management Recommendations:

Increase native plant cover along the shoreline.



Parcel number: 010-4538-16-000

Total Score: 3

Potential: Low

Parameter	Property value	Point value
Percent canopy cover	40	1
Percent shrub and herbaceous (undisturbed)	40	1
Percent lawn, impervious, and other surfaces	60	1
Number of buildings and other human structures	0	0
Presence/ Absence of lawn or soil sloping to lake	0	0
Presence/Absence of bare soil deposits	0	0
Presence/ Absence of bare sand deposits	0	0

## Management Recommendations:

Increase native plant and canopy cover along the shoreline.



Parcel number: 010-4538-17-000

Total Score: 3

Potential: Low

Parameter	Property value	Point value
Percent canopy cover	40	1
Percent shrub and herbaceous (undisturbed)	60	1
Percent lawn, impervious, and other surfaces	40	1
Number of buildings and other human structures	0	0
Presence/ Absence of lawn or soil sloping to lake	0	0
Presence/Absence of bare soil deposits	0	0
Presence/ Absence of bare sand deposits	0	0

## Management Recommendations:

Increase canopy and native plant cover.



Parcel number: 010-4538-18-000

Total Score: 2
Potential: Low

Parameter	Property value	Point value
Percent canopy cover	30	2
Percent shrub and herbaceous (undisturbed)	90	0
Percent lawn, impervious, and other surfaces	10	0
Number of buildings and other human structures	0	0
Presence/ Absence of lawn or soil sloping to lake	0	0
Presence/Absence of bare soil deposits	0	0
Presence/ Absence of bare sand deposits	0	0

## Management Recommendations:



Parcel number: 010-4538-30-000

Total Score: 2
Potential: Low

Parameter	Property value	Point value
Percent canopy cover	80	0
Percent shrub and herbaceous (undisturbed)	90	0
Percent lawn, impervious, and other surfaces	10	0
Number of buildings and other human structures	0	0
Presence/ Absence of lawn or soil sloping to lake	0	0
Presence/Absence of bare soil deposits	1	2
Presence/ Absence of bare sand deposits	0	0

## Management Recommendations:

Cover bare soil with native plants.



# No Potential Parcels- Barron County

All Barron County parcels not seen above

Parcel number: 010-0030-03-500

Total Score: 1

Potential: None

Parameter	Property value	Point value
Percent canopy cover	40	1
Percent shrub and herbaceous (undisturbed)	70	0
Percent lawn, impervious, and other surfaces	30	0
Number of buildings and other human structures	0	0
Presence/ Absence of lawn or soil sloping to lake	0	0
Presence/Absence of bare soil deposits	0	0
Presence/ Absence of bare sand deposits	0	0

## Management Recommendations:

Parcel number: 010-0150-00-400

Total Score: 0

Potential: None

Parameter	Property value	Point value
Percent canopy cover	100	0
Percent shrub and herbaceous (undisturbed)	95	0
Percent lawn, impervious, and other surfaces	5	0
Number of buildings and other human structures	0	0
Presence/ Absence of lawn or soil sloping to lake	0	0
Presence/Absence of bare soil deposits	0	0
Presence/ Absence of bare sand deposits	0	0

## Management Recommendations:

Parcel number: 010-0200-03-000

Total Score: 0

Potential: None

Parameter	Property value	Point value
Percent canopy cover	100	0
Percent shrub and herbaceous (undisturbed)	100	0
Percent lawn, impervious, and other surfaces	0	0
Number of buildings and other human structures	0	0
Presence/ Absence of lawn or soil sloping to lake	0	0
Presence/Absence of bare soil deposits	0	0
Presence/ Absence of bare sand deposits	0	0

## Management Recommendations:

Parcel number: 010-0300-02-000

Total Score: 0

Potential: None

Parameter	Property value	Point value
Percent canopy cover	90	0
Percent shrub and herbaceous (undisturbed)	85	0
Percent lawn, impervious, and other surfaces	15	0
Number of buildings and other human structures	0	0
Presence/ Absence of lawn or soil sloping to lake	0	0
Presence/Absence of bare soil deposits	0	0
Presence/ Absence of bare sand deposits	0	0

## Management Recommendations:

Parcel number: 010-0300-03-000

Total Score: 0

Potential: None

Parameter	Property value	Point value
Percent canopy cover	80	0
Percent shrub and herbaceous (undisturbed)	70	0
Percent lawn, impervious, and other surfaces	30	0
Number of buildings and other human structures	0	0
Presence/ Absence of lawn or soil sloping to lake	0	0
Presence/Absence of bare soil deposits	0	0
Presence/ Absence of bare sand deposits	0	0

## Management Recommendations:

Parcel number: 010-0300-07-000

Total Score: 1

Potential: None

Parameter	Property value	Point value
Percent canopy cover	80	0
Percent shrub and herbaceous (undisturbed)	70	0
Percent lawn, impervious, and other surfaces	30	0
Number of buildings and other human structures	1	1
Presence/ Absence of lawn or soil sloping to lake	0	0
Presence/Absence of bare soil deposits	0	0
Presence/ Absence of bare sand deposits	0	0

## Management Recommendations:

Parcel number: 010-0300-11-000

Total Score: 0

Potential: None

Parameter	Property value	Point value
Percent canopy cover	100	0
Percent shrub and herbaceous (undisturbed)	100	0
Percent lawn, impervious, and other surfaces	0	0
Number of buildings and other human structures	0	0
Presence/ Absence of lawn or soil sloping to lake	0	0
Presence/Absence of bare soil deposits	0	0
Presence/ Absence of bare sand deposits	0	0

## Management Recommendations:

Parcel number: 010-0300-15-000

Total Score: 0

Potential: None

Parameter	Property value	Point value
Percent canopy cover	100	0
Percent shrub and herbaceous (undisturbed)	95	0
Percent lawn, impervious, and other surfaces	5	0
Number of buildings and other human structures	0	0
Presence/ Absence of lawn or soil sloping to lake	0	0
Presence/Absence of bare soil deposits	0	0
Presence/ Absence of bare sand deposits	0	0

## Management Recommendations:

Parcel number: 010-0300-18-000

Total Score: 0

Potential: None

Parameter	Property value	Point value
Percent canopy cover	100	0
Percent shrub and herbaceous (undisturbed)	95	0
Percent lawn, impervious, and other surfaces	5	0
Number of buildings and other human structures	0	0
Presence/ Absence of lawn or soil sloping to lake	0	0
Presence/Absence of bare soil deposits	0	0
Presence/ Absence of bare sand deposits	0	0

## Management Recommendations:

Parcel number: 010-0300-19-000

Total Score: 0

Potential: None

Parameter	Property value	Point value
Percent canopy cover	100	0
Percent shrub and herbaceous (undisturbed)	100	0
Percent lawn, impervious, and other surfaces	0	0
Number of buildings and other human structures	0	0
Presence/ Absence of lawn or soil sloping to lake	0	0
Presence/Absence of bare soil deposits	0	0
Presence/ Absence of bare sand deposits	0	0

# Management Recommendations:

Parcel number: 010-0300-20-000

Total Score: 0

Potential: None

Parameter	Property value	Point value
Percent canopy cover	100	0
Percent shrub and herbaceous (undisturbed)	100	0
Percent lawn, impervious, and other surfaces	0	0
Number of buildings and other human structures	0	0
Presence/ Absence of lawn or soil sloping to lake	0	0
Presence/Absence of bare soil deposits	0	0
Presence/ Absence of bare sand deposits	0	0

# Management Recommendations:

Parcel number: 010-0300-22-000

Total Score: 0

Potential: None

Parameter	Property value	Point value
Percent canopy cover	100	0
Percent shrub and herbaceous (undisturbed)	95	0
Percent lawn, impervious, and other surfaces	5	0
Number of buildings and other human structures	0	0
Presence/ Absence of lawn or soil sloping to lake	0	0
Presence/Absence of bare soil deposits	0	0
Presence/ Absence of bare sand deposits	0	0

# Management Recommendations:

Parcel number: 010-0300-26-000

Total Score: 0

Potential: None

Parameter	Property value	Point value
Percent canopy cover	100	0
Percent shrub and herbaceous (undisturbed)	95	0
Percent lawn, impervious, and other surfaces	5	0
Number of buildings and other human structures	0	0
Presence/ Absence of lawn or soil sloping to lake	0	0
Presence/Absence of bare soil deposits	0	0
Presence/ Absence of bare sand deposits	0	0

# Management Recommendations:

Parcel number: 010-0300-27-001

Total Score: 0

Potential: None

Parameter	Property value	Point value
Percent canopy cover	100	0
Percent shrub and herbaceous (undisturbed)	100	0
Percent lawn, impervious, and other surfaces	0	0
Number of buildings and other human structures	0	0
Presence/ Absence of lawn or soil sloping to lake	0	0
Presence/Absence of bare soil deposits	0	0
Presence/ Absence of bare sand deposits	0	0

# Management Recommendations:

Parcel number: 010-0300-28-000

Total Score: 0

Potential: None

Parameter	Property value	Point value
Percent canopy cover	100	0
Percent shrub and herbaceous (undisturbed)	100	0
Percent lawn, impervious, and other surfaces	0	0
Number of buildings and other human structures	0	0
Presence/ Absence of lawn or soil sloping to lake	0	0
Presence/Absence of bare soil deposits	0	0
Presence/ Absence of bare sand deposits	0	0

# Management Recommendations:

Parcel number: 010-0300-28-011

Total Score: 0

Potential: None

Parameter	Property value	Point value
Percent canopy cover	100	0
Percent shrub and herbaceous (undisturbed)	100	0
Percent lawn, impervious, and other surfaces	0	0
Number of buildings and other human structures	0	0
Presence/ Absence of lawn or soil sloping to lake	0	0
Presence/Absence of bare soil deposits	0	0
Presence/ Absence of bare sand deposits	0	0

# Management Recommendations:

Parcel number: 010-0300-30-000

Total Score: 1

Potential: None

Parameter	Property value	Point value
Percent canopy cover	50	1
Percent shrub and herbaceous (undisturbed)	70	0
Percent lawn, impervious, and other surfaces	30	0
Number of buildings and other human structures	0	0
Presence/ Absence of lawn or soil sloping to lake	0	0
Presence/Absence of bare soil deposits	0	0
Presence/ Absence of bare sand deposits	0	0

# Management Recommendations:

Parcel number: 010-0300-31-000

Total Score: 0

Potential: None

Parameter	Property value	Point value
Percent canopy cover	100	0
Percent shrub and herbaceous (undisturbed)	95	0
Percent lawn, impervious, and other surfaces	5	0
Number of buildings and other human structures	0	0
Presence/ Absence of lawn or soil sloping to lake	0	0
Presence/Absence of bare soil deposits	0	0
Presence/ Absence of bare sand deposits	0	0

# Management Recommendations:

Parcel number: 010-0300-37-000

Total Score: 0

Potential: None

Parameter	Property value	Point value
Percent canopy cover	100	0
Percent shrub and herbaceous (undisturbed)	95	0
Percent lawn, impervious, and other surfaces	5	0
Number of buildings and other human structures	0	0
Presence/ Absence of lawn or soil sloping to lake	0	0
Presence/Absence of bare soil deposits	0	0
Presence/ Absence of bare sand deposits	0	0

# Management Recommendations:

Parcel number: 010-0300-38-000

Total Score: 0

Potential: None

Parameter	Property value	Point value
Percent canopy cover	100	0
Percent shrub and herbaceous (undisturbed)	100	0
Percent lawn, impervious, and other surfaces	0	0
Number of buildings and other human structures	0	0
Presence/ Absence of lawn or soil sloping to lake	0	0
Presence/Absence of bare soil deposits	0	0
Presence/ Absence of bare sand deposits	0	0

# Management Recommendations:

Parcel number: 010-0300-43-000

Total Score: 0

Potential: None

Parameter	Property value	Point value
Percent canopy cover	75	0
Percent shrub and herbaceous (undisturbed)	70	0
Percent lawn, impervious, and other surfaces	30	0
Number of buildings and other human structures	0	0
Presence/ Absence of lawn or soil sloping to lake	0	0
Presence/Absence of bare soil deposits	0	0
Presence/ Absence of bare sand deposits	0	0

# Management Recommendations:

Parcel number: 010-0415-62-300

Total Score: 0

Potential: None

Parameter	Property value	Point value
Percent canopy cover	100	0
Percent shrub and herbaceous (undisturbed)	90	0
Percent lawn, impervious, and other surfaces	10	0
Number of buildings and other human structures	0	0
Presence/ Absence of lawn or soil sloping to lake	0	0
Presence/Absence of bare soil deposits	0	0
Presence/ Absence of bare sand deposits	0	0

## Management Recommendations:

Parcel number: 010-1000-02-000

Total Score: 0

Potential: None

Parameter	Property value	Point value
Percent canopy cover	100	0
Percent shrub and herbaceous (undisturbed)	100	0
Percent lawn, impervious, and other surfaces	0	0
Number of buildings and other human structures	0	0
Presence/ Absence of lawn or soil sloping to lake	0	0
Presence/Absence of bare soil deposits	0	0
Presence/ Absence of bare sand deposits	0	0

## Management Recommendations:

Parcel number: 010-1000-05-000

Total Score: 0

Potential: None

Parameter	Property value	Point value
Percent canopy cover	80	0
		_
Percent shrub and herbaceous	90	0
(undisturbed)		
Percent lawn, impervious, and other	10	0
surfaces		
Number of buildings and other	0	0
human structures		
Presence/ Absence of lawn or soil	0	0
sloping to lake		
Presence/Absence of bare soil	0	0
deposits		
Presence/ Absence of bare sand	0	0
deposits		

## Management Recommendations:

Parcel number: 010-1000-06-000

Total Score: 0

Potential: None

Parameter	Property value	Point value
Percent canopy cover	100	0
Percent shrub and herbaceous (undisturbed)	95	0
Percent lawn, impervious, and other surfaces	5	0
Number of buildings and other human structures	0	0
Presence/ Absence of lawn or soil sloping to lake	0	0
Presence/Absence of bare soil deposits	0	0
Presence/ Absence of bare sand deposits	0	0

# Management Recommendations:

Parcel number: 010-1000-07-000

Total Score: 0

Potential: None

Parameter	Property value	Point value
Percent canopy cover	100	0
Percent shrub and herbaceous (undisturbed)	95	0
Percent lawn, impervious, and other surfaces	5	0
Number of buildings and other human structures	0	0
Presence/ Absence of lawn or soil sloping to lake	0	0
Presence/Absence of bare soil deposits	0	0
Presence/ Absence of bare sand deposits	0	0

# Management Recommendations:

Parcel number: 010-1000-14-000

Total Score: 0

Potential: None

Parameter	Property value	Point value
Percent canopy cover	100	0
Percent shrub and herbaceous (undisturbed)	100	0
Percent lawn, impervious, and other surfaces	0	0
Number of buildings and other human structures	0	0
Presence/ Absence of lawn or soil sloping to lake	0	0
Presence/Absence of bare soil deposits	0	0
Presence/ Absence of bare sand deposits	0	0

# Management Recommendations:

Parcel number: 010-1000-20-000

Total Score: 0

Potential: None

Parameter	Property value	Point value
Percent canopy cover	85	0
Percent shrub and herbaceous (undisturbed)	95	0
Percent lawn, impervious, and other surfaces	5	0
Number of buildings and other human structures	0	0
Presence/ Absence of lawn or soil sloping to lake	0	0
Presence/Absence of bare soil deposits	0	0
Presence/ Absence of bare sand deposits	0	0

# Management Recommendations:

Parcel number: 010-1000-22-000

Total Score: 1

Potential: None

Parameter	Property value	Point value
Percent canopy cover	80	0
Percent shrub and herbaceous (undisturbed)	80	0
Percent lawn, impervious, and other surfaces	20	0
Number of buildings and other human structures	1	1
Presence/ Absence of lawn or soil sloping to lake	0	0
Presence/Absence of bare soil deposits	0	0
Presence/ Absence of bare sand deposits	0	0

## Management Recommendations:

Parcel number: 010-1000-27-000

Total Score: 0

Potential: None

Parameter	Property value	Point value
Percent canopy cover	100	0
Percent shrub and herbaceous (undisturbed)	100	0
Percent lawn, impervious, and other surfaces	0	0
Number of buildings and other human structures	0	0
Presence/ Absence of lawn or soil sloping to lake	0	0
Presence/Absence of bare soil deposits	0	0
Presence/ Absence of bare sand deposits	0	0

# Management Recommendations:

Parcel number: 010-1100-06-000

Total Score: 0

Potential: None

Parameter	Property value	Point value
Percent canopy cover	100	0
Percent shrub and herbaceous (undisturbed)	100	0
Percent lawn, impervious, and other surfaces	0	0
Number of buildings and other human structures	0	0
Presence/ Absence of lawn or soil sloping to lake	0	0
Presence/Absence of bare soil deposits	0	0
Presence/ Absence of bare sand deposits	0	0

## Management Recommendations:

Parcel number: 010-1100-07-000

Total Score: 0

Potential: None

Parameter	Property value	Point value
Percent canopy cover	100	0
Percent shrub and herbaceous (undisturbed)	100	0
Percent lawn, impervious, and other surfaces	0	0
Number of buildings and other human structures	0	0
Presence/ Absence of lawn or soil sloping to lake	0	0
Presence/Absence of bare soil deposits	0	0
Presence/ Absence of bare sand deposits	0	0

# Management Recommendations:

Parcel number: 010-1100-08-000

Total Score: 0

Potential: None

Parameter	Property value	Point value
Percent canopy cover	95	0
Percent shrub and herbaceous (undisturbed)	90	0
Percent lawn, impervious, and other surfaces	10	0
Number of buildings and other human structures	0	0
Presence/ Absence of lawn or soil sloping to lake	0	0
Presence/Absence of bare soil deposits	0	0
Presence/ Absence of bare sand deposits	0	0

# Management Recommendations:

Parcel number: 010-1100-16-000

Total Score: 1

Potential: None

Parameter	Property value	Point value
Percent canopy cover	100	0
Percent shrub and herbaceous (undisturbed)	90	0
Percent lawn, impervious, and other surfaces	10	0
Number of buildings and other human structures	1	1
Presence/ Absence of lawn or soil sloping to lake	0	0
Presence/Absence of bare soil deposits	0	0
Presence/ Absence of bare sand deposits	0	0

# Management Recommendations:

Parcel number: 010-1100-20-000

Total Score: 0

Potential: None

Parameter	Property value	Point value
Percent canopy cover	100	0
Percent shrub and herbaceous (undisturbed)	100	0
Percent lawn, impervious, and other surfaces	0	0
Number of buildings and other human structures	0	0
Presence/ Absence of lawn or soil sloping to lake	0	0
Presence/Absence of bare soil deposits	0	0
Presence/ Absence of bare sand deposits	0	0

# Management Recommendations:

Parcel number: 010-1100-21-000

Total Score: 0

Potential: None

Parameter	Property value	Point value
Percent canopy cover	95	0
Percent shrub and herbaceous (undisturbed)	95	0
Percent lawn, impervious, and other surfaces	5	0
Number of buildings and other human structures	0	0
Presence/ Absence of lawn or soil sloping to lake	0	0
Presence/Absence of bare soil deposits	0	0
Presence/ Absence of bare sand deposits	0	0

# Management Recommendations:

Parcel number: 010-1100-24-000

Total Score: 0

Potential: None

Parameter	Property value	Point value
Percent canopy cover	100	0
Percent shrub and herbaceous (undisturbed)	95	0
Percent lawn, impervious, and other surfaces	5	0
Number of buildings and other human structures	0	0
Presence/ Absence of lawn or soil sloping to lake	0	0
Presence/Absence of bare soil deposits	0	0
Presence/ Absence of bare sand deposits	0	0

# Management Recommendations:

Parcel number: 010-1500-06-000

Total Score: 1

Potential: None

Parameter	Property value	Point value
Percent canopy cover	100	0
Percent shrub and herbaceous (undisturbed)	80	0
Percent lawn, impervious, and other surfaces	20	0
Number of buildings and other human structures	1	1
Presence/ Absence of lawn or soil sloping to lake	0	0
Presence/Absence of bare soil deposits	0	0
Presence/ Absence of bare sand deposits	0	0

# Management Recommendations:

Parcel number: 010-1500-06-001

Total Score: 0

Potential: None

Parameter	Property value	Point value
Percent canopy cover	100	0
Percent shrub and herbaceous (undisturbed)	90	0
Percent lawn, impervious, and other surfaces	10	0
Number of buildings and other human structures	0	0
Presence/ Absence of lawn or soil sloping to lake	0	0
Presence/Absence of bare soil deposits	0	0
Presence/ Absence of bare sand deposits	0	0

# Management Recommendations:

Parcel number: 010-1500-07-001

Total Score: 0

Potential: None

Parameter	Property value	Point value
Percent canopy cover	100	0
Percent shrub and herbaceous (undisturbed)	100	0
Percent lawn, impervious, and other surfaces	0	0
Number of buildings and other human structures	0	0
Presence/ Absence of lawn or soil sloping to lake	0	0
Presence/Absence of bare soil deposits	0	0
Presence/ Absence of bare sand deposits	0	0

# Management Recommendations:

Parcel number: 010-1500-10-000

Total Score: 0

Potential: None

Parameter	Property value	Point value
Percent canopy cover	90	0
Percent shrub and herbaceous (undisturbed)	80	0
Percent lawn, impervious, and other surfaces	20	0
Number of buildings and other human structures	0	0
Presence/ Absence of lawn or soil sloping to lake	0	0
Presence/Absence of bare soil deposits	0	0
Presence/ Absence of bare sand deposits	0	0

# Management Recommendations:

Parcel number: 010-1500-14-000

Total Score: 0

Potential: None

Parameter	Property value	Point value
Percent canopy cover	100	0
Percent shrub and herbaceous (undisturbed)	100	0
Percent lawn, impervious, and other surfaces	0	0
Number of buildings and other human structures	0	0
Presence/ Absence of lawn or soil sloping to lake	0	0
Presence/Absence of bare soil deposits	0	0
Presence/ Absence of bare sand deposits	0	0

# Management Recommendations:

Parcel number: 010-1500-15-000

Total Score: 0

Potential: None

Parameter	Property value	Point value
Percent canopy cover	75	0
Percent shrub and herbaceous (undisturbed)	90	0
Percent lawn, impervious, and other surfaces	10	0
Number of buildings and other human structures	0	0
Presence/ Absence of lawn or soil sloping to lake	0	0
Presence/Absence of bare soil deposits	0	0
Presence/ Absence of bare sand deposits	0	0

# Management Recommendations:

Parcel number: 010-1500-17-000

Total Score: 0

Potential: None

Parameter	Property value	Point value
Percent canopy cover	100	0
Percent shrub and herbaceous (undisturbed)	100	0
Percent lawn, impervious, and other surfaces	0	0
Number of buildings and other human structures	0	0
Presence/ Absence of lawn or soil sloping to lake	0	0
Presence/Absence of bare soil deposits	0	0
Presence/ Absence of bare sand deposits	0	0

# Management Recommendations:

Parcel number: 010-1500-18-000

Total Score: 0

Potential: None

Parameter	Property value	Point value
Percent canopy cover	100	0
Percent shrub and herbaceous (undisturbed)	100	0
Percent lawn, impervious, and other surfaces	0	0
Number of buildings and other human structures	0	0
Presence/ Absence of lawn or soil sloping to lake	0	0
Presence/Absence of bare soil deposits	0	0
Presence/ Absence of bare sand deposits	0	0

# Management Recommendations:

Parcel number: 010-1500-19-000

Total Score: 0

Potential: None

Parameter	Property value	Point value
Percent canopy cover	90	0
Percent shrub and herbaceous (undisturbed)	85	0
Percent lawn, impervious, and other surfaces	15	0
Number of buildings and other human structures	0	0
Presence/ Absence of lawn or soil sloping to lake	0	0
Presence/Absence of bare soil deposits	0	0
Presence/ Absence of bare sand deposits	0	0

# Management Recommendations:

Parcel number: 010-1500-20-000

Total Score: 0

Potential: None

Parameter	Property value	Point value
Percent canopy cover	100	0
Percent shrub and herbaceous (undisturbed)	95	0
Percent lawn, impervious, and other surfaces	5	0
Number of buildings and other human structures	0	0
Presence/ Absence of lawn or soil sloping to lake	0	0
Presence/Absence of bare soil deposits	0	0
Presence/ Absence of bare sand deposits	0	0

# Management Recommendations:

Parcel number: 010-1500-23-000

Total Score: 0

Potential: None

Parameter	Property value	Point value
Percent canopy cover	100	0
Percent shrub and herbaceous (undisturbed)	100	0
Percent lawn, impervious, and other surfaces	0	0
Number of buildings and other human structures	0	0
Presence/ Absence of lawn or soil sloping to lake	0	0
Presence/Absence of bare soil deposits	0	0
Presence/ Absence of bare sand deposits	0	0

# Management Recommendations:

Parcel number: 010-1500-24-000

Total Score: 0

Potential: None

Parameter	Property value	Point value
Percent canopy cover	100	0
Percent shrub and herbaceous (undisturbed)	100	0
Percent lawn, impervious, and other surfaces	0	0
Number of buildings and other human structures	0	0
Presence/ Absence of lawn or soil sloping to lake	0	0
Presence/Absence of bare soil deposits	0	0
Presence/ Absence of bare sand deposits	0	0

# Management Recommendations:

Parcel number: 010-1500-27-001

Total Score: 0

Potential: None

Parameter	Property value	Point value
Percent canopy cover	100	0
Percent shrub and herbaceous (undisturbed)	100	0
Percent lawn, impervious, and other surfaces	0	0
Number of buildings and other human structures	0	0
Presence/ Absence of lawn or soil sloping to lake	0	0
Presence/Absence of bare soil deposits	0	0
Presence/ Absence of bare sand deposits	0	0

# Management Recommendations:

Parcel number: 010-1500-27-011

Total Score: 0

Potential: None

Parameter	Property value	Point value
Percent canopy cover	100	0
Percent shrub and herbaceous (undisturbed)	100	0
Percent lawn, impervious, and other surfaces	0	0
Number of buildings and other human structures	0	0
Presence/ Absence of lawn or soil sloping to lake	0	0
Presence/Absence of bare soil deposits	0	0
Presence/ Absence of bare sand deposits	0	0

# Management Recommendations:

Parcel number: 010-1500-27-072

Total Score: 0

Potential: None

Parameter	Property value	Point value
Percent canopy cover	100	0
Percent shrub and herbaceous (undisturbed)	100	0
Percent lawn, impervious, and other surfaces	0	0
Number of buildings and other human structures	0	0
Presence/ Absence of lawn or soil sloping to lake	0	0
Presence/Absence of bare soil deposits	0	0
Presence/ Absence of bare sand deposits	0	0

# Management Recommendations:

Parcel number: 010-1500-30-000

Total Score: 0

Potential: None

Parameter	Property value	Point value
Percent canopy cover	100	0
Percent shrub and herbaceous (undisturbed)	100	0
Percent lawn, impervious, and other surfaces	0	0
Number of buildings and other human structures	0	0
Presence/ Absence of lawn or soil sloping to lake	0	0
Presence/Absence of bare soil deposits	0	0
Presence/ Absence of bare sand deposits	0	0

# Management Recommendations:

Parcel number: 010-1500-38-000

Total Score: 0

Potential: None

Parameter	Property value	Point value
Percent canopy cover	100	0
Percent shrub and herbaceous (undisturbed)	95	0
Percent lawn, impervious, and other surfaces	5	0
Number of buildings and other human structures	0	0
Presence/ Absence of lawn or soil sloping to lake	0	0
Presence/Absence of bare soil deposits	0	0
Presence/ Absence of bare sand deposits	0	0

## Management Recommendations:

Parcel number: 010-1500-39-000

Total Score: 0

Potential: None

Parameter	Property value	Point value
Percent canopy cover	100	0
Percent shrub and herbaceous (undisturbed)	100	0
Percent lawn, impervious, and other surfaces	0	0
Number of buildings and other human structures	0	0
Presence/ Absence of lawn or soil sloping to lake	0	0
Presence/Absence of bare soil deposits	0	0
Presence/ Absence of bare sand deposits	0	0

# Management Recommendations:

Parcel number: 010-1500-41-000

Total Score: 0

Potential: None

Parameter	Property value	Point value
Percent canopy cover	100	0
Percent shrub and herbaceous (undisturbed)	100	0
Percent lawn, impervious, and other surfaces	0	0
Number of buildings and other human structures	0	0
Presence/ Absence of lawn or soil sloping to lake	0	0
Presence/Absence of bare soil deposits	0	0
Presence/ Absence of bare sand deposits	0	0

# Management Recommendations:

Parcel number: 010-1500-43-000

Total Score: 0

Potential: None

Parameter	Property value	Point value
Percent canopy cover	100	0
Percent shrub and herbaceous (undisturbed)	95	0
Percent lawn, impervious, and other surfaces	5	0
Number of buildings and other human structures	0	0
Presence/ Absence of lawn or soil sloping to lake	0	0
Presence/Absence of bare soil deposits	0	0
Presence/ Absence of bare sand deposits	0	0

## Management Recommendations:

Parcel number: 010-1500-46-000

Total Score: 0

Potential: None

Parameter	Property value	Point value
Percent canopy cover	100	0
Percent shrub and herbaceous (undisturbed)	95	0
Percent lawn, impervious, and other surfaces	5	0
Number of buildings and other human structures	0	0
Presence/ Absence of lawn or soil sloping to lake	0	0
Presence/Absence of bare soil deposits	0	0
Presence/ Absence of bare sand deposits	0	0

# Management Recommendations:

Parcel number: 010-1500-47-000

Total Score: 1

Potential: None

Parameter	Property value	Point value
Percent canopy cover	40	1
Percent shrub and herbaceous (undisturbed)	95	0
Percent lawn, impervious, and other surfaces	5	0
Number of buildings and other human structures	0	0
Presence/ Absence of lawn or soil sloping to lake	0	0
Presence/Absence of bare soil deposits	0	0
Presence/ Absence of bare sand deposits	0	0

# Management Recommendations:

Total Score: 0

Potential: None

Parameter	Property value	Point value
Percent canopy cover	100	0
Percent shrub and herbaceous (undisturbed)	95	0
Percent lawn, impervious, and other surfaces	5	0
Number of buildings and other human structures	0	0
Presence/ Absence of lawn or soil sloping to lake	0	0
Presence/Absence of bare soil deposits	0	0
Presence/ Absence of bare sand deposits	0	0

# Management Recommendations:

Total Score: 0

Potential: None

Parameter	Property value	Point value
Percent canopy cover	80	0
Percent shrub and herbaceous (undisturbed)	95	0
Percent lawn, impervious, and other surfaces	5	0
Number of buildings and other human structures	0	0
Presence/ Absence of lawn or soil sloping to lake	0	0
Presence/Absence of bare soil deposits	0	0
Presence/ Absence of bare sand deposits	0	0

## Management Recommendations:

Total Score: 0

Potential: None

Parameter	Property value	Point value
Percent canopy cover	100	0
Percent shrub and herbaceous (undisturbed)	100	0
Percent lawn, impervious, and other surfaces	0	0
Number of buildings and other human structures	0	0
Presence/ Absence of lawn or soil sloping to lake	0	0
Presence/Absence of bare soil deposits	0	0
Presence/ Absence of bare sand deposits	0	0

# Management Recommendations:

Total Score: 1

Potential: None

Parameter	Property value	Point value
Percent canopy cover	80	0
Percent shrub and herbaceous (undisturbed)	90	0
Percent lawn, impervious, and other surfaces	10	0
Number of buildings and other human structures	0	0
Presence/ Absence of lawn or soil sloping to lake	1	1
Presence/Absence of bare soil deposits	0	0
Presence/ Absence of bare sand deposits	0	0

# Management Recommendations:

Total Score: 1

Potential: None

Parameter	Property value	Point value
Percent canopy cover	40	1
Percent shrub and herbaceous (undisturbed)	95	0
Percent lawn, impervious, and other surfaces	5	0
Number of buildings and other human structures	0	0
Presence/ Absence of lawn or soil sloping to lake	0	0
Presence/Absence of bare soil deposits	0	0
Presence/ Absence of bare sand deposits	0	0

# Management Recommendations:

Total Score: 0

Potential: None

Parameter	Property value	Point value
Percent canopy cover	80	0
Percent shrub and herbaceous (undisturbed)	95	0
Percent lawn, impervious, and other surfaces	5	0
Number of buildings and other human structures	0	0
Presence/ Absence of lawn or soil sloping to lake	0	0
Presence/Absence of bare soil deposits	0	0
Presence/ Absence of bare sand deposits	0	0

## Management Recommendations:

Total Score: 0

Potential: None

Parameter	Property value	Point value
Percent canopy cover	70	0
Percent shrub and herbaceous (undisturbed)	95	0
Percent lawn, impervious, and other surfaces	5	0
Number of buildings and other human structures	0	0
Presence/ Absence of lawn or soil sloping to lake	0	0
Presence/Absence of bare soil deposits	0	0
Presence/ Absence of bare sand deposits	0	0

# Management Recommendations:

Total Score: 0

Potential: None

Parameter	Property value	Point value
Percent canopy cover	95	0
Percent shrub and herbaceous (undisturbed)	95	0
Percent lawn, impervious, and other surfaces	5	0
Number of buildings and other human structures	0	0
Presence/ Absence of lawn or soil sloping to lake	0	0
Presence/Absence of bare soil deposits	0	0
Presence/ Absence of bare sand deposits	0	0

# Management Recommendations:

Total Score: 0

Potential: None

Parameter	Property value	Point value
Percent canopy cover	100	0
Percent shrub and herbaceous (undisturbed)	95	0
Percent lawn, impervious, and other surfaces	5	0
Number of buildings and other human structures	0	0
Presence/ Absence of lawn or soil sloping to lake	0	0
Presence/Absence of bare soil deposits	0	0
Presence/ Absence of bare sand deposits	0	0

## Management Recommendations:

Total Score: 0

Potential: None

Parameter	Property value	Point value
Percent canopy cover	100	0
Percent shrub and herbaceous (undisturbed)	100	0
Percent lawn, impervious, and other surfaces	0	0
Number of buildings and other human structures	0	0
Presence/ Absence of lawn or soil sloping to lake	0	0
Presence/Absence of bare soil deposits	0	0
Presence/ Absence of bare sand deposits	0	0

# Management Recommendations:

Total Score: 0

Potential: None

Parameter	Property value	Point value
Percent canopy cover	100	0
Percent shrub and herbaceous (undisturbed)	100	0
Percent lawn, impervious, and other surfaces	0	0
Number of buildings and other human structures	0	0
Presence/ Absence of lawn or soil sloping to lake	0	0
Presence/Absence of bare soil deposits	0	0
Presence/ Absence of bare sand deposits	0	0

# Management Recommendations:

Total Score: 0

Potential: None

Parameter	Property value	Point value
Percent canopy cover	100	0
Percent shrub and herbaceous (undisturbed)	95	0
Percent lawn, impervious, and other surfaces	5	0
Number of buildings and other human structures	0	0
Presence/ Absence of lawn or soil sloping to lake	0	0
Presence/Absence of bare soil deposits	0	0
Presence/ Absence of bare sand deposits	0	0

# Management Recommendations:

Total Score: 0

Potential: None

Parameter	Property value	Point value
Percent canopy cover	100	0
Percent shrub and herbaceous (undisturbed)	95	0
Percent lawn, impervious, and other surfaces	5	0
Number of buildings and other human structures	0	0
Presence/ Absence of lawn or soil sloping to lake	0	0
Presence/Absence of bare soil deposits	0	0
Presence/ Absence of bare sand deposits	0	0

## Management Recommendations:

Total Score: 0

Potential: None

Parameter	Property value	Point value
Percent canopy cover	95	0
Percent shrub and herbaceous (undisturbed)	95	0
Percent lawn, impervious, and other surfaces	5	0
Number of buildings and other human structures	0	0
Presence/ Absence of lawn or soil sloping to lake	0	0
Presence/Absence of bare soil deposits	0	0
Presence/ Absence of bare sand deposits	0	0

## Management Recommendations:

Total Score: 0

Potential: None

Parameter	Property value	Point value
Percent canopy cover	95	0
Percent shrub and herbaceous (undisturbed)	95	0
Percent lawn, impervious, and other surfaces	5	0
Number of buildings and other human structures	0	0
Presence/ Absence of lawn or soil sloping to lake	0	0
Presence/Absence of bare soil deposits	0	0
Presence/ Absence of bare sand deposits	0	0

# Management Recommendations:

Total Score: 0

Potential: None

Parameter	Property value	Point value
Percent canopy cover	100	0
Percent shrub and herbaceous (undisturbed)	100	0
Percent lawn, impervious, and other surfaces	0	0
Number of buildings and other human structures	0	0
Presence/ Absence of lawn or soil sloping to lake	0	0
Presence/Absence of bare soil deposits	0	0
Presence/ Absence of bare sand deposits	0	0

# Management Recommendations:

Total Score: 1

Potential: None

Parameter	Property value	Point value
Percent canopy cover	95	0
Percent shrub and herbaceous (undisturbed)	85	0
Percent lawn, impervious, and other surfaces	15	0
Number of buildings and other human structures	0	0
Presence/ Absence of lawn or soil sloping to lake	1	1
Presence/Absence of bare soil deposits	0	0
Presence/ Absence of bare sand deposits	0	0

# Management Recommendations:

Total Score: 0

Potential: None

Parameter	Property value	Point value
Percent canopy cover	80	0
Percent shrub and herbaceous (undisturbed)	100	0
Percent lawn, impervious, and other surfaces	0	0
Number of buildings and other human structures	0	0
Presence/ Absence of lawn or soil sloping to lake	0	0
Presence/Absence of bare soil deposits	0	0
Presence/ Absence of bare sand deposits	0	0

## Management Recommendations:

Total Score: 0

Potential: None

Parameter	Property value	Point value
Percent canopy cover	90	0
Percent shrub and herbaceous (undisturbed)	80	0
Percent lawn, impervious, and other surfaces	20	0
Number of buildings and other human structures	0	0
Presence/ Absence of lawn or soil sloping to lake	0	0
Presence/Absence of bare soil deposits	0	0
Presence/ Absence of bare sand deposits	0	0

# Management Recommendations:

Total Score: 0

Potential: None

Parameter	Property value	Point value
Percent canopy cover	100	0
Percent shrub and herbaceous (undisturbed)	100	0
Percent lawn, impervious, and other surfaces	0	0
Number of buildings and other human structures	0	0
Presence/ Absence of lawn or soil sloping to lake	0	0
Presence/Absence of bare soil deposits	0	0
Presence/ Absence of bare sand deposits	0	0

# Management Recommendations:

Total Score: 0

Potential: None

Parameter	Property value	Point value
Percent canopy cover	85	0
Percent shrub and herbaceous (undisturbed)	95	0
Percent lawn, impervious, and other surfaces	5	0
Number of buildings and other human structures	0	0
Presence/ Absence of lawn or soil sloping to lake	0	0
Presence/Absence of bare soil deposits	0	0
Presence/ Absence of bare sand deposits	0	0

## Management Recommendations:

Total Score: 0

Potential: None

Parameter	Property value	Point value
Percent canopy cover	100	0
Percent shrub and herbaceous (undisturbed)	100	0
Percent lawn, impervious, and other surfaces	0	0
Number of buildings and other human structures	0	0
Presence/ Absence of lawn or soil sloping to lake	0	0
Presence/Absence of bare soil deposits	0	0
Presence/ Absence of bare sand deposits	0	0

# Management Recommendations:

Total Score: 0

Potential: None

Parameter	Property value	Point value
Percent canopy cover	100	0
Percent shrub and herbaceous (undisturbed)	95	0
Percent lawn, impervious, and other surfaces	5	0
Number of buildings and other human structures	0	0
Presence/ Absence of lawn or soil sloping to lake	0	0
Presence/Absence of bare soil deposits	0	0
Presence/ Absence of bare sand deposits	0	0

# Management Recommendations:

Total Score: 0

Potential: None

Parameter	Property value	Point value
Percent canopy cover	100	0
Percent shrub and herbaceous (undisturbed)	95	0
Percent lawn, impervious, and other surfaces	5	0
Number of buildings and other human structures	0	0
Presence/ Absence of lawn or soil sloping to lake	0	0
Presence/Absence of bare soil deposits	0	0
Presence/ Absence of bare sand deposits	0	0

# Management Recommendations:

Total Score: 0

Potential: None

Parameter	Property value	Point value
Percent canopy cover	95	0
Percent shrub and herbaceous (undisturbed)	95	0
Percent lawn, impervious, and other surfaces	5	0
Number of buildings and other human structures	0	0
Presence/ Absence of lawn or soil sloping to lake	0	0
Presence/Absence of bare soil deposits	0	0
Presence/ Absence of bare sand deposits	0	0

# Management Recommendations:

Total Score: 1

Potential: None

Parameter	Property value	Point value
Percent canopy cover	95	0
Percent shrub and herbaceous (undisturbed)	80	0
Percent lawn, impervious, and other surfaces	20	0
Number of buildings and other human structures	0	0
Presence/ Absence of lawn or soil sloping to lake	1	1
Presence/Absence of bare soil deposits	0	0
Presence/ Absence of bare sand deposits	0	0

# Management Recommendations:

Total Score: 0

Potential: None

Parameter	Property value	Point value
Percent canopy cover	100	0
Percent shrub and herbaceous (undisturbed)	100	0
Percent lawn, impervious, and other surfaces	0	0
Number of buildings and other human structures	0	0
Presence/ Absence of lawn or soil sloping to lake	0	0
Presence/Absence of bare soil deposits	0	0
Presence/ Absence of bare sand deposits	0	0

# Management Recommendations:

Total Score: 0

Potential: None

Parameter	Property value	Point value
Percent canopy cover	100	0
Percent shrub and herbaceous (undisturbed)	100	0
Percent lawn, impervious, and other surfaces	0	0
Number of buildings and other human structures	0	0
Presence/ Absence of lawn or soil sloping to lake	0	0
Presence/Absence of bare soil deposits	0	0
Presence/ Absence of bare sand deposits	0	0

# Management Recommendations:

Total Score: 0

Potential: None

Parameter	Property value	Point value
Percent canopy cover	100	0
Percent shrub and herbaceous (undisturbed)	95	0
Percent lawn, impervious, and other surfaces	5	0
Number of buildings and other human structures	0	0
Presence/ Absence of lawn or soil sloping to lake	0	0
Presence/Absence of bare soil deposits	0	0
Presence/ Absence of bare sand deposits	0	0

# Management Recommendations:

Total Score: 0

Potential: None

Parameter	Property value	Point value
Percent canopy cover	100	0
Percent shrub and herbaceous (undisturbed)	100	0
Percent lawn, impervious, and other surfaces	0	0
Number of buildings and other human structures	0	0
Presence/ Absence of lawn or soil sloping to lake	0	0
Presence/Absence of bare soil deposits	0	0
Presence/ Absence of bare sand deposits	0	0

# Management Recommendations:

Parcel number: 010-3000-14-000

Total Score: 1

Potential: None

Parameter	Property value	Point value
Percent canopy cover	40	1
Percent shrub and herbaceous (undisturbed)	90	0
Percent lawn, impervious, and other surfaces	10	0
Number of buildings and other human structures	0	0
Presence/ Absence of lawn or soil sloping to lake	0	0
Presence/Absence of bare soil deposits	0	0
Presence/ Absence of bare sand deposits	0	0

## Management Recommendations:

Parcel number: 010-4001-02-000

Total Score: 0

Potential: None

Parameter	Property value	Point value
Percent canopy cover	100	0
Percent shrub and herbaceous (undisturbed)	100	0
Percent lawn, impervious, and other surfaces	0	0
Number of buildings and other human structures	0	0
Presence/ Absence of lawn or soil sloping to lake	0	0
Presence/Absence of bare soil deposits	0	0
Presence/ Absence of bare sand deposits	0	0

# Management Recommendations:

Total Score: 0

Potential: None

Parameter	Property value	Point value
Percent canopy cover	80	0
Percent shrub and herbaceous (undisturbed)	100	0
Percent lawn, impervious, and other surfaces	0	0
Number of buildings and other human structures	0	0
Presence/ Absence of lawn or soil sloping to lake	0	0
Presence/Absence of bare soil deposits	0	0
Presence/ Absence of bare sand deposits	0	0

# Management Recommendations:

Parcel number: 010-4001-05-000

Total Score: 1

Potential: None

Parameter	Property value	Point value
Percent canopy cover	95	0
Percent shrub and herbaceous (undisturbed)	85	0
Percent lawn, impervious, and other surfaces	15	0
Number of buildings and other human structures	1	1
Presence/ Absence of lawn or soil sloping to lake	0	0
Presence/Absence of bare soil deposits	0	0
Presence/ Absence of bare sand deposits	0	0

# Management Recommendations:

Parcel number: 010-4001-07-000

Total Score: 0

Potential: None

Parameter	Property value	Point value
Percent canopy cover	100	0
Percent shrub and herbaceous (undisturbed)	100	0
Percent lawn, impervious, and other surfaces	0	0
Number of buildings and other human structures	0	0
Presence/ Absence of lawn or soil sloping to lake	0	0
Presence/Absence of bare soil deposits	0	0
Presence/ Absence of bare sand deposits	0	0

# Management Recommendations:

Parcel number: 010-4001-11-000

Total Score: 0

Potential: None

Parameter	Property value	Point value
Percent canopy cover	100	0
Percent shrub and herbaceous (undisturbed)	95	0
Percent lawn, impervious, and other surfaces	5	0
Number of buildings and other human structures	0	0
Presence/ Absence of lawn or soil sloping to lake	0	0
Presence/Absence of bare soil deposits	0	0
Presence/ Absence of bare sand deposits	0	0

## Management Recommendations:

Parcel number: 010-4001-12-000

Total Score: 0

Potential: None

Parameter	Property value	Point value
Percent canopy cover	90	0
Percent shrub and herbaceous (undisturbed)	70	0
Percent lawn, impervious, and other surfaces	30	0
Number of buildings and other human structures	0	0
Presence/ Absence of lawn or soil sloping to lake	0	0
Presence/Absence of bare soil deposits	0	0
Presence/ Absence of bare sand deposits	0	0

# Management Recommendations:

Parcel number: 010-4001-13-000

Total Score: 0

Potential: None

Parameter	Property value	Point value
Percent canopy cover	90	0
Percent shrub and herbaceous (undisturbed)	70	0
Percent lawn, impervious, and other surfaces	30	0
Number of buildings and other human structures	0	0
Presence/ Absence of lawn or soil sloping to lake	0	0
Presence/Absence of bare soil deposits	0	0
Presence/ Absence of bare sand deposits	0	0

## Management Recommendations:

Parcel number: 010-4001-16-000

Total Score: 0

Potential: None

Parameter	Property value	Point value
Percent canopy cover	90	0
Percent shrub and herbaceous (undisturbed)	75	0
Percent lawn, impervious, and other surfaces	25	0
Number of buildings and other human structures	0	0
Presence/ Absence of lawn or soil sloping to lake	0	0
Presence/Absence of bare soil deposits	0	0
Presence/ Absence of bare sand deposits	0	0

# Management Recommendations:

Parcel number: 010-4001-17-000

Total Score: 0

Potential: None

Parameter	Property value	Point value
Percent canopy cover	100	0
Percent shrub and herbaceous (undisturbed)	95	0
Percent lawn, impervious, and other surfaces	5	0
Number of buildings and other human structures	0	0
Presence/ Absence of lawn or soil sloping to lake	0	0
Presence/Absence of bare soil deposits	0	0
Presence/ Absence of bare sand deposits	0	0

# Management Recommendations:

Parcel number: 010-4001-19-000

Total Score: 0

Potential: None

Parameter	Property value	Point value
Percent canopy cover	100	0
Percent shrub and herbaceous (undisturbed)	100	0
Percent lawn, impervious, and other surfaces	0	0
Number of buildings and other human structures	0	0
Presence/ Absence of lawn or soil sloping to lake	0	0
Presence/Absence of bare soil deposits	0	0
Presence/ Absence of bare sand deposits	0	0

# Management Recommendations:

Parcel number: 010-4001-21-000

Total Score: 0

Potential: None

Parameter	Property value	Point value
Percent canopy cover	95	0
Percent shrub and herbaceous (undisturbed)	75	0
Percent lawn, impervious, and other surfaces	25	0
Number of buildings and other human structures	0	0
Presence/ Absence of lawn or soil sloping to lake	0	0
Presence/Absence of bare soil deposits	0	0
Presence/ Absence of bare sand deposits	0	0

# Management Recommendations:

Parcel number: 010-4001-23-000

Total Score: 0

Potential: None

Parameter	Property value	Point value
Percent canopy cover	100	0
Percent shrub and herbaceous (undisturbed)	95	0
Percent lawn, impervious, and other surfaces	5	0
Number of buildings and other human structures	0	0
Presence/ Absence of lawn or soil sloping to lake	0	0
Presence/Absence of bare soil deposits	0	0
Presence/ Absence of bare sand deposits	0	0

# Management Recommendations:

Parcel number: 010-4001-25-000

Total Score: 0

Potential: None

Parameter	Property value	Point value
Percent canopy cover	100	0
Percent shrub and herbaceous (undisturbed)	95	0
Percent lawn, impervious, and other surfaces	5	0
Number of buildings and other human structures	0	0
Presence/ Absence of lawn or soil sloping to lake	0	0
Presence/Absence of bare soil deposits	0	0
Presence/ Absence of bare sand deposits	0	0

# Management Recommendations:

Parcel number: 010-4001-26-000

Total Score: 0

Potential: None

Parameter	Property value	Point value
Percent canopy cover	100	0
Percent shrub and herbaceous (undisturbed)	100	0
Percent lawn, impervious, and other surfaces	0	0
Number of buildings and other human structures	0	0
Presence/ Absence of lawn or soil sloping to lake	0	0
Presence/Absence of bare soil deposits	0	0
Presence/ Absence of bare sand deposits	0	0

# Management Recommendations:

Parcel number: 010-4001-30-000

Total Score: 0

Potential: None

Parameter	Property value	Point value
Percent canopy cover	100	0
Percent shrub and herbaceous (undisturbed)	95	0
Percent lawn, impervious, and other surfaces	5	0
Number of buildings and other human structures	0	0
Presence/ Absence of lawn or soil sloping to lake	0	0
Presence/Absence of bare soil deposits	0	0
Presence/ Absence of bare sand deposits	0	0

# Management Recommendations:

Parcel number: 010-4001-31-000

Total Score: 0

Potential: None

Parameter	Property value	Point value
Percent canopy cover		0
Percent shrub and herbaceous		0
(undisturbed)		
Percent lawn, impervious, and other		0
surfaces		
Number of buildings and other	0	0
human structures		
Presence/ Absence of lawn or soil	0	0
sloping to lake		
Presence/Absence of bare soil	0	0
deposits		
Presence/ Absence of bare sand	0	0
deposits		

## Management Recommendations:

Parcel number: 010-4001-37-000

Total Score: 0

Potential: None

Parameter	Property value	Point value
Percent canopy cover		0
Percent shrub and herbaceous (undisturbed)		0
Percent lawn, impervious, and other surfaces		0
Number of buildings and other human structures	0	0
Presence/ Absence of lawn or soil sloping to lake	0	0
Presence/Absence of bare soil deposits	0	0
Presence/ Absence of bare sand deposits	0	0

# Management Recommendations:

Parcel number: 010-4001-39-000

Total Score: 0

Potential: None

Parameter	Property value	Point value
Percent canopy cover	70	0
Percent shrub and herbaceous (undisturbed)	70	0
Percent lawn, impervious, and other surfaces	30	0
Number of buildings and other human structures	0	0
Presence/ Absence of lawn or soil sloping to lake	0	0
Presence/Absence of bare soil deposits	0	0
Presence/ Absence of bare sand deposits	0	0

## Management Recommendations:

Parcel number: 010-4001-41-000

Total Score: 0

Potential: None

Parameter	Property value	Point value
Percent canopy cover	100	0
Percent shrub and herbaceous (undisturbed)	100	0
Percent lawn, impervious, and other surfaces	0	0
Number of buildings and other human structures	0	0
Presence/ Absence of lawn or soil sloping to lake	0	0
Presence/Absence of bare soil deposits	0	0
Presence/ Absence of bare sand deposits	0	0

# Management Recommendations:

Parcel number: 010-4001-42-000

Total Score: 0

Potential: None

Parameter	Property value	Point value
Percent canopy cover	95	0
Percent shrub and herbaceous (undisturbed)	80	0
Percent lawn, impervious, and other surfaces	20	0
Number of buildings and other human structures	0	0
Presence/ Absence of lawn or soil sloping to lake	0	0
Presence/Absence of bare soil deposits	0	0
Presence/ Absence of bare sand deposits	0	0

# Management Recommendations:

Parcel number: 010-4001-44-000

Total Score: 0

Potential: None

Parameter	Property value	Point value
Percent canopy cover	90	0
Percent shrub and herbaceous (undisturbed)	90	0
Percent lawn, impervious, and other surfaces	10	0
Number of buildings and other human structures	0	0
Presence/ Absence of lawn or soil sloping to lake	0	0
Presence/Absence of bare soil deposits	0	0
Presence/ Absence of bare sand deposits	0	0

# Management Recommendations:

Parcel number: 010-4112-22-000

Total Score: 0

Potential: None

Parameter	Property value	Point value
Percent canopy cover	90	0
Percent shrub and herbaceous (undisturbed)	95	0
Percent lawn, impervious, and other surfaces	5	0
Number of buildings and other human structures	0	0
Presence/ Absence of lawn or soil sloping to lake	0	0
Presence/Absence of bare soil deposits	0	0
Presence/ Absence of bare sand deposits	0	0

# Management Recommendations:

Parcel number: 010-4112-24-000

Total Score: 0

Potential: None

Parameter	Property value	Point value
Percent canopy cover	95	0
Percent shrub and herbaceous (undisturbed)	95	0
Percent lawn, impervious, and other surfaces	5	0
Number of buildings and other human structures	0	0
Presence/ Absence of lawn or soil sloping to lake	0	0
Presence/Absence of bare soil deposits	0	0
Presence/ Absence of bare sand deposits	0	0

# Management Recommendations:

Parcel number: 010-4112-25-000

Total Score: 0

Potential: None

Parameter	Property value	Point value
Percent canopy cover	100	0
Percent shrub and herbaceous (undisturbed)	95	0
Percent lawn, impervious, and other surfaces	5	0
Number of buildings and other human structures	0	0
Presence/ Absence of lawn or soil sloping to lake	0	0
Presence/Absence of bare soil deposits	0	0
Presence/ Absence of bare sand deposits	0	0

# Management Recommendations:

Parcel number: 010-4112-26-000

Total Score: 0

Potential: None

Parameter	Property value	Point value
Percent canopy cover	100	0
Percent shrub and herbaceous (undisturbed)	95	0
Percent lawn, impervious, and other surfaces	5	0
Number of buildings and other human structures	0	0
Presence/ Absence of lawn or soil sloping to lake	0	0
Presence/Absence of bare soil deposits	0	0
Presence/ Absence of bare sand deposits	0	0

# Management Recommendations:

Parcel number: 010-4112-28-000

Total Score: 0

Potential: None

Parameter	Property value	Point value
Percent canopy cover	100	0
Percent shrub and herbaceous (undisturbed)	95	0
Percent lawn, impervious, and other surfaces	5	0
Number of buildings and other human structures	0	0
Presence/ Absence of lawn or soil sloping to lake	0	0
Presence/Absence of bare soil deposits	0	0
Presence/ Absence of bare sand deposits	0	0

# Management Recommendations:

Parcel number: 010-4112-29-000

Total Score: 0

Potential: None

Parameter	Property value	Point value
Percent canopy cover	100	0
Percent shrub and herbaceous (undisturbed)	100	0
Percent lawn, impervious, and other surfaces	0	0
Number of buildings and other human structures	0	0
Presence/ Absence of lawn or soil sloping to lake	0	0
Presence/Absence of bare soil deposits	0	0
Presence/ Absence of bare sand deposits	0	0

# Management Recommendations:

Parcel number: 010-4112-37-000

Total Score: 0

Potential: None

Parameter	Property value	Point value
Percent canopy cover	70	0
Percent shrub and herbaceous (undisturbed)	80	0
Percent lawn, impervious, and other surfaces	20	0
Number of buildings and other human structures	0	0
Presence/ Absence of lawn or soil sloping to lake	0	0
Presence/Absence of bare soil deposits	0	0
Presence/ Absence of bare sand deposits	0	0

# Management Recommendations:

Parcel number: 010-4112-38-000

Total Score: 0

Potential: None

Parameter	Property value	Point value
Percent canopy cover	100	0
Percent shrub and herbaceous (undisturbed)	100	0
Percent lawn, impervious, and other surfaces	0	0
Number of buildings and other human structures	0	0
Presence/ Absence of lawn or soil sloping to lake	0	0
Presence/Absence of bare soil deposits	0	0
Presence/ Absence of bare sand deposits	0	0

## Management Recommendations:

Parcel number: 010-4112-39-000

Total Score: 1

Potential: None

Parameter	Property value	Point value
Percent canopy cover	80	0
Percent shrub and herbaceous (undisturbed)	75	0
Percent lawn, impervious, and other surfaces	25	0
Number of buildings and other human structures	1	1
Presence/ Absence of lawn or soil sloping to lake	0	0
Presence/Absence of bare soil deposits	0	0
Presence/ Absence of bare sand deposits	0	0

## Management Recommendations:

Parcel number: 010-4144-02-000

Total Score: 0

Potential: None

Parameter	Property value	Point value
Percent canopy cover	100	0
Percent shrub and herbaceous (undisturbed)	95	0
Percent lawn, impervious, and other surfaces	5	0
Number of buildings and other human structures	0	0
Presence/ Absence of lawn or soil sloping to lake	0	0
Presence/Absence of bare soil deposits	0	0
Presence/ Absence of bare sand deposits	0	0

## Management Recommendations:

Parcel number: 010-4144-03-000

Total Score: 0

Potential: None

Parameter	Property value	Point value
Percent canopy cover	100	0
Percent shrub and herbaceous (undisturbed)	90	0
Percent lawn, impervious, and other surfaces	10	0
Number of buildings and other human structures	0	0
Presence/ Absence of lawn or soil sloping to lake	0	0
Presence/Absence of bare soil deposits	0	0
Presence/ Absence of bare sand deposits	0	0

# Management Recommendations:

Parcel number: 010-4156-09-000

Total Score: 0

Potential: None

Parameter	Property value	Point value
Percent canopy cover	95	0
Percent shrub and herbaceous (undisturbed)	85	0
Percent lawn, impervious, and other surfaces	15	0
Number of buildings and other human structures	0	0
Presence/ Absence of lawn or soil sloping to lake	0	0
Presence/Absence of bare soil deposits	0	0
Presence/ Absence of bare sand deposits	0	0

# Management Recommendations:

Parcel number: 010-4156-14-000

Total Score: 0

Potential: None

Parameter	Property value	Point value
Percent canopy cover	100	0
Percent shrub and herbaceous (undisturbed)	100	0
Percent lawn, impervious, and other surfaces	0	0
Number of buildings and other human structures	0	0
Presence/ Absence of lawn or soil sloping to lake	0	0
Presence/Absence of bare soil deposits	0	0
Presence/ Absence of bare sand deposits	0	0

# Management Recommendations:

Parcel number: 010-4156-17-000

Total Score: 0

Potential: None

Parameter	Property value	Point value
Percent canopy cover	100	0
Percent shrub and herbaceous (undisturbed)	80	0
Percent lawn, impervious, and other surfaces	20	0
Number of buildings and other human structures	0	0
Presence/ Absence of lawn or soil sloping to lake	0	0
Presence/Absence of bare soil deposits	0	0
Presence/ Absence of bare sand deposits	0	0

# Management Recommendations:

Parcel number: 010-4156-19-000

Total Score: 0

Potential: None

Parameter	Property value	Point value
Percent canopy cover	80	0
Percent shrub and herbaceous (undisturbed)	90	0
Percent lawn, impervious, and other surfaces	10	0
Number of buildings and other human structures	0	0
Presence/ Absence of lawn or soil sloping to lake	0	0
Presence/Absence of bare soil deposits	0	0
Presence/ Absence of bare sand deposits	0	0

# Management Recommendations:

Parcel number: 010-4156-21-000

Total Score: 1

Potential: None

Parameter	Property value	Point value
Percent canopy cover	70	0
Percent shrub and herbaceous (undisturbed)	80	0
Percent lawn, impervious, and other surfaces	20	0
Number of buildings and other human structures	1	1
Presence/ Absence of lawn or soil sloping to lake	0	0
Presence/Absence of bare soil deposits	0	0
Presence/ Absence of bare sand deposits	0	0

# Management Recommendations:

Parcel number: 010-4156-24-000

Total Score: 0

Potential: None

Parameter	Property value	Point value
Percent canopy cover	100	0
Percent shrub and herbaceous (undisturbed)	100	0
Percent lawn, impervious, and other surfaces	0	0
Number of buildings and other human structures	0	0
Presence/ Absence of lawn or soil sloping to lake	0	0
Presence/Absence of bare soil deposits	0	0
Presence/ Absence of bare sand deposits	0	0

# Management Recommendations:

Parcel number: 010-4222-02-000

Total Score: 0

Potential: None

Parameter	Property value	Point value
Percent canopy cover	100	0
Percent shrub and herbaceous (undisturbed)	95	0
Percent lawn, impervious, and other surfaces	5	0
Number of buildings and other human structures	0	0
Presence/ Absence of lawn or soil sloping to lake	0	0
Presence/Absence of bare soil deposits	0	0
Presence/ Absence of bare sand deposits	0	0

# Management Recommendations:

Parcel number: 010-4222-04-000

Total Score: 0

Potential: None

Parameter	Property value	Point value
Percent canopy cover	90	0
Percent shrub and herbaceous (undisturbed)	95	0
Percent lawn, impervious, and other surfaces	5	0
Number of buildings and other human structures	0	0
Presence/ Absence of lawn or soil sloping to lake	0	0
Presence/Absence of bare soil deposits	0	0
Presence/ Absence of bare sand deposits	0	0

## Management Recommendations:

Parcel number: 010-4222-05-000

Total Score: 0

Potential: None

Parameter	Property value	Point value
Percent canopy cover	100	0
Percent shrub and herbaceous (undisturbed)	100	0
Percent lawn, impervious, and other surfaces	0	0
Number of buildings and other human structures	0	0
Presence/ Absence of lawn or soil sloping to lake	0	0
Presence/Absence of bare soil deposits	0	0
Presence/ Absence of bare sand deposits	0	0

# Management Recommendations:

Parcel number: 010-4222-06-000

Total Score: 0

Potential: None

Parameter	Property value	Point value
Percent canopy cover	100	0
Percent shrub and herbaceous (undisturbed)	95	0
Percent lawn, impervious, and other surfaces	5	0
Number of buildings and other human structures	0	0
Presence/ Absence of lawn or soil sloping to lake	0	0
Presence/Absence of bare soil deposits	0	0
Presence/ Absence of bare sand deposits	0	0

## Management Recommendations:

Parcel number: 010-4222-07-000

Total Score: 1

Potential: None

Parameter	Property value	Point value
Percent canopy cover	40	1
Percent shrub and herbaceous (undisturbed)	95	0
Percent lawn, impervious, and other surfaces	5	0
Number of buildings and other human structures	0	0
Presence/ Absence of lawn or soil sloping to lake	0	0
Presence/Absence of bare soil deposits	0	0
Presence/ Absence of bare sand deposits	0	0

# Management Recommendations:

Parcel number: 010-4222-08-000

Total Score: 1

Potential: None

Parameter	Property value	Point value
Percent canopy cover	95	0
Percent shrub and herbaceous (undisturbed)	90	0
Percent lawn, impervious, and other surfaces	10	0
Number of buildings and other human structures	1	1
Presence/ Absence of lawn or soil sloping to lake	0	0
Presence/Absence of bare soil deposits	0	0
Presence/ Absence of bare sand deposits	0	0

# Management Recommendations:

Parcel number: 010-4222-09-000

Total Score: 0

Potential: None

Parameter	Property value	Point value
Percent canopy cover	100	0
Percent shrub and herbaceous (undisturbed)	95	0
Percent lawn, impervious, and other surfaces	5	0
Number of buildings and other human structures	0	0
Presence/ Absence of lawn or soil sloping to lake	0	0
Presence/Absence of bare soil deposits	0	0
Presence/ Absence of bare sand deposits	0	0

# Management Recommendations:

Parcel number: 010-4222-10-000

Total Score: 0

Potential: None

Parameter	Property value	Point value
Percent canopy cover	95	0
Percent shrub and herbaceous (undisturbed)	95	0
Percent lawn, impervious, and other surfaces	5	0
Number of buildings and other human structures	0	0
Presence/ Absence of lawn or soil sloping to lake	0	0
Presence/Absence of bare soil deposits	0	0
Presence/ Absence of bare sand deposits	0	0

# Management Recommendations:

Parcel number: 010-4222-11-000

Total Score: 0

Potential: None

Parameter	Property value	Point value
Percent canopy cover	100	0
Percent shrub and herbaceous (undisturbed)	95	0
Percent lawn, impervious, and other surfaces	5	0
Number of buildings and other human structures	0	0
Presence/ Absence of lawn or soil sloping to lake	0	0
Presence/Absence of bare soil deposits	0	0
Presence/ Absence of bare sand deposits	0	0

# Management Recommendations:

Parcel number: 010-4222-12-000

Total Score: 0

Potential: None

Parameter	Property value	Point value
Percent canopy cover	100	0
Percent shrub and herbaceous (undisturbed)	95	0
Percent lawn, impervious, and other surfaces	5	0
Number of buildings and other human structures	0	0
Presence/ Absence of lawn or soil sloping to lake	0	0
Presence/Absence of bare soil deposits	0	0
Presence/ Absence of bare sand deposits	0	0

# Management Recommendations:

Parcel number: 010-4222-12-500

Total Score: 0

Potential: None

Parameter	Property value	Point value
Percent canopy cover	100	0
Percent shrub and herbaceous (undisturbed)	95	0
Percent lawn, impervious, and other surfaces	5	0
Number of buildings and other human structures	0	0
Presence/ Absence of lawn or soil sloping to lake	0	0
Presence/Absence of bare soil deposits	0	0
Presence/ Absence of bare sand deposits	0	0

# Management Recommendations:

Parcel number: 010-4222-14-000

Total Score: 0

Potential: None

Parameter	Property value	Point value
Percent canopy cover	100	0
Percent shrub and herbaceous (undisturbed)	100	0
Percent lawn, impervious, and other surfaces	0	0
Number of buildings and other human structures	0	0
Presence/ Absence of lawn or soil sloping to lake	0	0
Presence/Absence of bare soil deposits	0	0
Presence/ Absence of bare sand deposits	0	0

# Management Recommendations:

Parcel number: 010-4310-05-000

Total Score: 0

Potential: None

Parameter	Property value	Point value
Percent canopy cover	100	0
Percent shrub and herbaceous (undisturbed)	100	0
Percent lawn, impervious, and other surfaces	0	0
Number of buildings and other human structures	0	0
Presence/ Absence of lawn or soil sloping to lake	0	0
Presence/Absence of bare soil deposits	0	0
Presence/ Absence of bare sand deposits	0	0

# Management Recommendations:

Parcel number: 010-4310-06-000

Total Score: 0

Potential: None

Parameter	Property value	Point value
Percent canopy cover	100	0
Percent shrub and herbaceous (undisturbed)	95	0
Percent lawn, impervious, and other surfaces	5	0
Number of buildings and other human structures	0	0
Presence/ Absence of lawn or soil sloping to lake	0	0
Presence/Absence of bare soil deposits	0	0
Presence/ Absence of bare sand deposits	0	0

# Management Recommendations:

Parcel number: 010-4310-07-000

Total Score: 0

Potential: None

Parameter	Property value	Point value
Percent canopy cover	80	0
Percent shrub and herbaceous (undisturbed)	95	0
Percent lawn, impervious, and other surfaces	5	0
Number of buildings and other human structures	0	0
Presence/ Absence of lawn or soil sloping to lake	0	0
Presence/Absence of bare soil deposits	0	0
Presence/ Absence of bare sand deposits	0	0

# Management Recommendations:

Parcel number: 010-4310-08-000

Total Score: 0

Potential: None

Parameter	Property value	Point value
Percent canopy cover	100	0
Percent shrub and herbaceous (undisturbed)	95	0
Percent lawn, impervious, and other surfaces	5	0
Number of buildings and other human structures	0	0
Presence/ Absence of lawn or soil sloping to lake	0	0
Presence/Absence of bare soil deposits	0	0
Presence/ Absence of bare sand deposits	0	0

# Management Recommendations:

Parcel number: 010-4310-10-000

Total Score: 0

Potential: None

Parameter	Property value	Point value
Percent canopy cover	100	0
Percent shrub and herbaceous (undisturbed)	95	0
Percent lawn, impervious, and other surfaces	5	0
Number of buildings and other human structures	0	0
Presence/ Absence of lawn or soil sloping to lake	0	0
Presence/Absence of bare soil deposits	0	0
Presence/ Absence of bare sand deposits	0	0

## Management Recommendations:

Parcel number: 010-4310-11-000

Total Score: 0

Potential: None

Parameter	Property value	Point value
Percent canopy cover	95	0
Percent shrub and herbaceous (undisturbed)	95	0
Percent lawn, impervious, and other surfaces	5	0
Number of buildings and other human structures	0	0
Presence/ Absence of lawn or soil sloping to lake	0	0
Presence/Absence of bare soil deposits	0	0
Presence/ Absence of bare sand deposits	0	0

# Management Recommendations:

Parcel number: 010-4310-12-000

Total Score: 0

Potential: None

Parameter	Property value	Point value
Percent canopy cover	100	0
Percent shrub and herbaceous (undisturbed)	100	0
Percent lawn, impervious, and other surfaces	0	0
Number of buildings and other human structures	0	0
Presence/ Absence of lawn or soil sloping to lake	0	0
Presence/Absence of bare soil deposits	0	0
Presence/ Absence of bare sand deposits	0	0

# Management Recommendations:

Parcel number: 010-4355-32-000

Total Score: 0

Potential: None

Parameter	Property value	Point value
Percent canopy cover	100	0
Percent shrub and herbaceous (undisturbed)	95	0
Percent lawn, impervious, and other surfaces	5	0
Number of buildings and other human structures	0	0
Presence/ Absence of lawn or soil sloping to lake	0	0
Presence/Absence of bare soil deposits	0	0
Presence/ Absence of bare sand deposits	0	0

## Management Recommendations:

Parcel number: 010-4355-33-000

Total Score: 1

Potential: None

Parameter	Property value	Point value
Percent canopy cover	60	1
Percent shrub and herbaceous (undisturbed)	70	0
Percent lawn, impervious, and other surfaces	30	0
Number of buildings and other human structures	0	0
Presence/ Absence of lawn or soil sloping to lake	0	0
Presence/Absence of bare soil deposits	0	0
Presence/ Absence of bare sand deposits	0	0

# Management Recommendations:

Parcel number: 010-4355-35-000

Total Score: 0

Potential: None

Parameter	Property value	Point value
Percent canopy cover	100	0
Percent shrub and herbaceous (undisturbed)	95	0
Percent lawn, impervious, and other surfaces	5	0
Number of buildings and other human structures	0	0
Presence/ Absence of lawn or soil sloping to lake	0	0
Presence/Absence of bare soil deposits	0	0
Presence/ Absence of bare sand deposits	0	0

# Management Recommendations:

Parcel number: 010-4355-36-000

Total Score: 0

Potential: None

Parameter	Property value	Point value
Percent canopy cover	100	0
Percent shrub and herbaceous (undisturbed)	100	0
Percent lawn, impervious, and other surfaces	0	0
Number of buildings and other human structures	0	0
Presence/ Absence of lawn or soil sloping to lake	0	0
Presence/Absence of bare soil deposits	0	0
Presence/ Absence of bare sand deposits	0	0

## Management Recommendations:

Parcel number: 010-4355-37-000

Total Score: 0

Potential: None

Parameter	Property value	Point value
Percent canopy cover	90	0
Percent shrub and herbaceous (undisturbed)	85	0
Percent lawn, impervious, and other surfaces	15	0
Number of buildings and other human structures	0	0
Presence/ Absence of lawn or soil sloping to lake	0	0
Presence/Absence of bare soil deposits	0	0
Presence/ Absence of bare sand deposits	0	0

# Management Recommendations:

Parcel number: 010-4355-38-000

Total Score: 0

Potential: None

Parameter	Property value	Point value
Percent canopy cover	90	0
Percent shrub and herbaceous (undisturbed)	90	0
Percent lawn, impervious, and other surfaces	10	0
Number of buildings and other human structures	0	0
Presence/ Absence of lawn or soil sloping to lake	0	0
Presence/Absence of bare soil deposits	0	0
Presence/ Absence of bare sand deposits	0	0

# Management Recommendations:

Parcel number: 010-4355-40-000

Total Score: 0

Potential: None

Parameter	Property value	Point value
Percent canopy cover	95	0
Percent shrub and herbaceous (undisturbed)	95	0
Percent lawn, impervious, and other surfaces	5	0
Number of buildings and other human structures	0	0
Presence/ Absence of lawn or soil sloping to lake	0	0
Presence/Absence of bare soil deposits	0	0
Presence/ Absence of bare sand deposits	0	0

# Management Recommendations:

Parcel number: 010-4355-41-000

Total Score: 0

Potential: None

Parameter	Property value	Point value
Percent canopy cover	90	0
Percent shrub and herbaceous (undisturbed)	95	0
Percent lawn, impervious, and other surfaces	5	0
Number of buildings and other human structures	0	0
Presence/ Absence of lawn or soil sloping to lake	0	0
Presence/Absence of bare soil deposits	0	0
Presence/ Absence of bare sand deposits	0	0

# Management Recommendations:

Parcel number: 010-4355-42-000

Total Score: 0

Potential: None

Parameter	Property value	Point value
Percent canopy cover	95	0
Percent shrub and herbaceous (undisturbed)	95	0
Percent lawn, impervious, and other surfaces	5	0
Number of buildings and other human structures	0	0
Presence/ Absence of lawn or soil sloping to lake	0	0
Presence/Absence of bare soil deposits	0	0
Presence/ Absence of bare sand deposits	0	0

# Management Recommendations:

Parcel number: 010-4355-43-000

Total Score: 0

Potential: None

Parameter	Property value	Point value
Percent canopy cover	90	0
Percent shrub and herbaceous (undisturbed)	90	0
Percent lawn, impervious, and other surfaces	10	0
Number of buildings and other human structures	0	0
Presence/ Absence of lawn or soil sloping to lake	0	0
Presence/Absence of bare soil deposits	0	0
Presence/ Absence of bare sand deposits	0	0

# Management Recommendations:

Parcel number: 010-4355-44-000

Total Score: 0

Potential: None

Parameter	Property value	Point value
Percent canopy cover	95	0
Percent shrub and herbaceous (undisturbed)	95	0
Percent lawn, impervious, and other surfaces	5	0
Number of buildings and other human structures	0	0
Presence/ Absence of lawn or soil sloping to lake	0	0
Presence/Absence of bare soil deposits	0	0
Presence/ Absence of bare sand deposits	0	0

## Management Recommendations:

Parcel number: 010-4355-46-000

Total Score: 0

Potential: None

Parameter	Property value	Point value
Percent canopy cover	95	0
Percent shrub and herbaceous (undisturbed)	95	0
Percent lawn, impervious, and other surfaces	5	0
Number of buildings and other human structures	0	0
Presence/ Absence of lawn or soil sloping to lake	0	0
Presence/Absence of bare soil deposits	0	0
Presence/ Absence of bare sand deposits	0	0

# Management Recommendations:

Parcel number: 010-4355-47-000

Total Score: 0

Potential: None

Parameter	Property value	Point value
Percent canopy cover	100	0
Percent shrub and herbaceous (undisturbed)	90	0
Percent lawn, impervious, and other surfaces	10	0
Number of buildings and other human structures	0	0
Presence/ Absence of lawn or soil sloping to lake	0	0
Presence/Absence of bare soil deposits	0	0
Presence/ Absence of bare sand deposits	0	0

# Management Recommendations:

Parcel number: 010-4355-48-000

Total Score: 0

Potential: None

Parameter	Property value	Point value
Percent canopy cover	70	0
Percent shrub and herbaceous (undisturbed)	95	0
Percent lawn, impervious, and other surfaces	5	0
Number of buildings and other human structures	0	0
Presence/ Absence of lawn or soil sloping to lake	0	0
Presence/Absence of bare soil deposits	0	0
Presence/ Absence of bare sand deposits	0	0

## Management Recommendations:

Parcel number: 010-4355-50-000

Total Score: 0

Potential: None

Parameter	Property value	Point value
Percent canopy cover	100	0
Percent shrub and herbaceous (undisturbed)	95	0
Percent lawn, impervious, and other surfaces	5	0
Number of buildings and other human structures	0	0
Presence/ Absence of lawn or soil sloping to lake	0	0
Presence/Absence of bare soil deposits	0	0
Presence/ Absence of bare sand deposits	0	0

# Management Recommendations:

Parcel number: 010-4355-52-000

Total Score: 0

Potential: None

Parameter	Property value	Point value
Percent canopy cover	100	0
Percent shrub and herbaceous (undisturbed)	75	0
Percent lawn, impervious, and other surfaces	25	0
Number of buildings and other human structures	0	0
Presence/ Absence of lawn or soil sloping to lake	0	0
Presence/Absence of bare soil deposits	0	0
Presence/ Absence of bare sand deposits	0	0

## Management Recommendations:

Parcel number: 010-4355-56-000

Total Score: 1

Potential: None

Parameter	Property value	Point value
Percent canopy cover	55	1
Percent shrub and herbaceous (undisturbed)	95	0
Percent lawn, impervious, and other surfaces	5	0
Number of buildings and other human structures	0	0
Presence/ Absence of lawn or soil sloping to lake	0	0
Presence/Absence of bare soil deposits	0	0
Presence/ Absence of bare sand deposits	0	0

# Management Recommendations:

Parcel number: 010-4355-57-000

Total Score: 1

Potential: None

Parameter	Property value	Point value
Percent canopy cover	45	1
Percent shrub and herbaceous (undisturbed)	95	0
Percent lawn, impervious, and other surfaces	5	0
Number of buildings and other human structures	0	0
Presence/ Absence of lawn or soil sloping to lake	0	0
Presence/Absence of bare soil deposits	0	0
Presence/ Absence of bare sand deposits	0	0

# Management Recommendations:

Parcel number: 010-4355-58-000

Total Score: 0

Potential: None

Parameter	Property value	Point value
Percent canopy cover	95	0
Percent shrub and herbaceous (undisturbed)	95	0
Percent lawn, impervious, and other surfaces	5	0
Number of buildings and other human structures	0	0
Presence/ Absence of lawn or soil sloping to lake	0	0
Presence/Absence of bare soil deposits	0	0
Presence/ Absence of bare sand deposits	0	0

# Management Recommendations:

Parcel number: 010-4355-59-000

Total Score: 0

Potential: None

Parameter	Property value	Point value
Percent canopy cover	100	0
Percent shrub and herbaceous (undisturbed)	80	0
Percent lawn, impervious, and other surfaces	20	0
Number of buildings and other human structures	0	0
Presence/ Absence of lawn or soil sloping to lake	0	0
Presence/Absence of bare soil deposits	0	0
Presence/ Absence of bare sand deposits	0	0

## Management Recommendations:

Parcel number: 010-4355-60-000

Total Score: 1

Potential: None

Parameter	Property value	Point value
Percent canopy cover	100	0
Percent shrub and herbaceous (undisturbed)	90	0
Percent lawn, impervious, and other surfaces	10	0
Number of buildings and other human structures	0	0
Presence/ Absence of lawn or soil sloping to lake	1	1
Presence/Absence of bare soil deposits	0	0
Presence/ Absence of bare sand deposits	0	0

# Management Recommendations:

Parcel number: 010-4355-61-000

Total Score: 0

Potential: None

Parameter	Property value	Point value
Percent canopy cover	85	0
Percent shrub and herbaceous (undisturbed)	75	0
Percent lawn, impervious, and other surfaces	25	0
Number of buildings and other human structures	0	0
Presence/ Absence of lawn or soil sloping to lake	0	0
Presence/Absence of bare soil deposits	0	0
Presence/ Absence of bare sand deposits	0	0

# Management Recommendations:

Parcel number: 010-4355-65-000

Total Score: 0

Potential: None

Parameter	Property value	Point value
Percent canopy cover	100	0
Percent shrub and herbaceous (undisturbed)	95	0
Percent lawn, impervious, and other surfaces	5	0
Number of buildings and other human structures	0	0
Presence/ Absence of lawn or soil sloping to lake	0	0
Presence/Absence of bare soil deposits	0	0
Presence/ Absence of bare sand deposits	0	0

# Management Recommendations:

Parcel number: 010-4355-66-000

Total Score: 0

Potential: None

Parameter	Property value	Point value
Percent canopy cover	90	0
Percent shrub and herbaceous (undisturbed)	90	0
Percent lawn, impervious, and other surfaces	10	0
Number of buildings and other human structures	0	0
Presence/ Absence of lawn or soil sloping to lake	0	0
Presence/Absence of bare soil deposits	0	0
Presence/ Absence of bare sand deposits	0	0

# Management Recommendations:

Parcel number: 010-4355-68-000

Total Score: 0

Potential: None

Parameter	Property value	Point value
Percent canopy cover	100	0
Percent shrub and herbaceous (undisturbed)	95	0
Percent lawn, impervious, and other surfaces	5	0
Number of buildings and other human structures	0	0
Presence/ Absence of lawn or soil sloping to lake	0	0
Presence/Absence of bare soil deposits	0	0
Presence/ Absence of bare sand deposits	0	0

# Management Recommendations:

Parcel number: 010-4355-69-000

Total Score: 0

Potential: None

Parameter	Property value	Point value
Percent canopy cover	70	0
Percent shrub and herbaceous (undisturbed)	95	0
Percent lawn, impervious, and other surfaces	5	0
Number of buildings and other human structures	0	0
Presence/ Absence of lawn or soil sloping to lake	0	0
Presence/Absence of bare soil deposits	0	0
Presence/ Absence of bare sand deposits	0	0

# Management Recommendations:

Parcel number: 010-4355-71-000

Total Score: 0

Potential: None

Parameter	Property value	Point value
Percent canopy cover	100	0
Percent shrub and herbaceous (undisturbed)	85	0
Percent lawn, impervious, and other surfaces	15	0
Number of buildings and other human structures	0	0
Presence/ Absence of lawn or soil sloping to lake	0	0
Presence/Absence of bare soil deposits	0	0
Presence/ Absence of bare sand deposits	0	0

# Management Recommendations:

Parcel number: 010-4355-87-000

Total Score: 0

Potential: None

Parameter	Property value	Point value
Percent canopy cover	100	0
Percent shrub and herbaceous (undisturbed)	100	0
Percent lawn, impervious, and other surfaces	0	0
Number of buildings and other human structures	0	0
Presence/ Absence of lawn or soil sloping to lake	0	0
Presence/Absence of bare soil deposits	0	0
Presence/ Absence of bare sand deposits	0	0

## Management Recommendations:

Parcel number: 010-4355-90-000

Total Score: 1

Potential: None

Parameter	Property value	Point value
Percent canopy cover	95	0
Percent shrub and herbaceous (undisturbed)	95	0
Percent lawn, impervious, and other surfaces	5	0
Number of buildings and other human structures	1	1
Presence/ Absence of lawn or soil sloping to lake	0	0
Presence/Absence of bare soil deposits	0	0
Presence/ Absence of bare sand deposits	0	0

# Management Recommendations:

Parcel number: 010-4355-91-000

Total Score: 0

Potential: None

Parameter	Property value	Point value
Percent canopy cover	100	0
Percent shrub and herbaceous (undisturbed)	95	0
Percent lawn, impervious, and other surfaces	5	0
Number of buildings and other human structures	0	0
Presence/ Absence of lawn or soil sloping to lake	0	0
Presence/Absence of bare soil deposits	0	0
Presence/ Absence of bare sand deposits	0	0

# Management Recommendations:

Parcel number: 010-4355-95-000

Total Score: 0

Potential: None

Parameter	Property value	Point value
Percent canopy cover	100	0
Percent shrub and herbaceous (undisturbed)	100	0
Percent lawn, impervious, and other surfaces	0	0
Number of buildings and other human structures	0	0
Presence/ Absence of lawn or soil sloping to lake	0	0
Presence/Absence of bare soil deposits	0	0
Presence/ Absence of bare sand deposits	0	0

# Management Recommendations:

Parcel number: 010-4405-03-000

Total Score: 0

Potential: None

Parameter	Property value	Point value
Percent canopy cover	95	0
Percent shrub and herbaceous (undisturbed)	85	0
Percent lawn, impervious, and other surfaces	15	0
Number of buildings and other human structures	0	0
Presence/ Absence of lawn or soil sloping to lake	0	0
Presence/Absence of bare soil deposits	0	0
Presence/ Absence of bare sand deposits	0	0

# Management Recommendations:

Parcel number: 010-4405-07-000

Total Score: 0

Potential: None

Parameter	Property value	Point value
Percent canopy cover	100	0
Percent shrub and herbaceous (undisturbed)	100	0
Percent lawn, impervious, and other surfaces	0	0
Number of buildings and other human structures	0	0
Presence/ Absence of lawn or soil sloping to lake	0	0
Presence/Absence of bare soil deposits	0	0
Presence/ Absence of bare sand deposits	0	0

# Management Recommendations:

Parcel number: 010-4405-08-000

Total Score: 0

Potential: None

Parameter	Property value	Point value
Percent canopy cover	85	0
Percent shrub and herbaceous (undisturbed)	95	0
Percent lawn, impervious, and other surfaces	5	0
Number of buildings and other human structures	0	0
Presence/ Absence of lawn or soil sloping to lake	0	0
Presence/Absence of bare soil deposits	0	0
Presence/ Absence of bare sand deposits	0	0

# Management Recommendations:

Parcel number: 010-4405-09-000

Total Score: 0

Potential: None

Parameter	Property value	Point value
Percent canopy cover	100	0
Percent shrub and herbaceous (undisturbed)	95	0
Percent lawn, impervious, and other surfaces	5	0
Number of buildings and other human structures	0	0
Presence/ Absence of lawn or soil sloping to lake	0	0
Presence/Absence of bare soil deposits	0	0
Presence/ Absence of bare sand deposits	0	0

# Management Recommendations:

Parcel number: 010-4405-10-000

Total Score: 0

Potential: None

Parameter	Property value	Point value
Percent canopy cover	90	0
Percent shrub and herbaceous (undisturbed)	90	0
Percent lawn, impervious, and other surfaces	10	0
Number of buildings and other human structures	0	0
Presence/ Absence of lawn or soil sloping to lake	0	0
Presence/Absence of bare soil deposits	0	0
Presence/ Absence of bare sand deposits	0	0

# Management Recommendations:

Parcel number: 010-4405-12-000

Total Score: 0

Potential: None

Parameter	Property value	Point value
Percent canopy cover	75	0
Percent shrub and herbaceous (undisturbed)	95	0
Percent lawn, impervious, and other surfaces	5	0
Number of buildings and other human structures	0	0
Presence/ Absence of lawn or soil sloping to lake	0	0
Presence/Absence of bare soil deposits	0	0
Presence/ Absence of bare sand deposits	0	0

# Management Recommendations:

Parcel number: 010-4405-13-000

Total Score: 0

Potential: None

Parameter	Property value	Point value
Percent canopy cover	95	0
Percent shrub and herbaceous (undisturbed)	95	0
Percent lawn, impervious, and other surfaces	5	0
Number of buildings and other human structures	0	0
Presence/ Absence of lawn or soil sloping to lake	0	0
Presence/Absence of bare soil deposits	0	0
Presence/ Absence of bare sand deposits	0	0

# Management Recommendations:

Parcel number: 010-4405-14-000

Total Score: 0

Potential: None

Parameter	Property value	Point value
Percent canopy cover	95	0
Percent shrub and herbaceous (undisturbed)	95	0
Percent lawn, impervious, and other surfaces	5	0
Number of buildings and other human structures	0	0
Presence/ Absence of lawn or soil sloping to lake	0	0
Presence/Absence of bare soil deposits	0	0
Presence/ Absence of bare sand deposits	0	0

# Management Recommendations:

Parcel number: 010-4405-16-000

Total Score: 0

Potential: None

Parameter	Property value	Point value
Percent canopy cover	100	0
Percent shrub and herbaceous (undisturbed)	95	0
Percent lawn, impervious, and other surfaces	5	0
Number of buildings and other human structures	0	0
Presence/ Absence of lawn or soil sloping to lake	0	0
Presence/Absence of bare soil deposits	0	0
Presence/ Absence of bare sand deposits	0	0

# Management Recommendations:

Parcel number: 010-4408-15-000

Total Score: 1

Potential: None

Parameter	Property value	Point value
Percent canopy cover	75	0
Percent shrub and herbaceous (undisturbed)	80	0
Percent lawn, impervious, and other surfaces	20	0
Number of buildings and other human structures	0	0
Presence/ Absence of lawn or soil sloping to lake	1	1
Presence/Absence of bare soil deposits	0	0
Presence/ Absence of bare sand deposits	0	0

# Management Recommendations:

Install a native plant buffer along the shoreline.

Parcel number: 010-4471-02-000

Total Score: 0

Potential: None

Parameter	Property value	Point value
Percent canopy cover	100	0
Percent shrub and herbaceous (undisturbed)	100	0
Percent lawn, impervious, and other surfaces	0	0
Number of buildings and other human structures	0	0
Presence/ Absence of lawn or soil sloping to lake	0	0
Presence/Absence of bare soil deposits	0	0
Presence/ Absence of bare sand deposits	0	0

# Management Recommendations:

Parcel number: 010-4471-03-000

Total Score: 0

Potential: None

Parameter	Property value	Point value
Percent canopy cover	70	0
Percent shrub and herbaceous (undisturbed)	95	0
Percent lawn, impervious, and other surfaces	5	0
Number of buildings and other human structures	0	0
Presence/ Absence of lawn or soil sloping to lake	0	0
Presence/Absence of bare soil deposits	0	0
Presence/ Absence of bare sand deposits	0	0

# Management Recommendations:

Parcel number: 010-4471-04-000

Total Score: 0

Potential: None

Parameter	Property value	Point value
Percent canopy cover	80	0
Percent shrub and herbaceous (undisturbed)	95	0
Percent lawn, impervious, and other surfaces	5	0
Number of buildings and other human structures	0	0
Presence/ Absence of lawn or soil sloping to lake	0	0
Presence/Absence of bare soil deposits	0	0
Presence/ Absence of bare sand deposits	0	0

## Management Recommendations:

Parcel number: 010-4471-05-000

Total Score: 1

Potential: None

Parameter	Property value	Point value
Percent canopy cover	65	1
Percent shrub and herbaceous (undisturbed)	90	0
Percent lawn, impervious, and other surfaces	10	0
Number of buildings and other human structures	0	0
Presence/ Absence of lawn or soil sloping to lake	0	0
Presence/Absence of bare soil deposits	0	0
Presence/ Absence of bare sand deposits	0	0

# Management Recommendations:

Parcel number: 010-4471-07-000

Total Score: 0

Potential: None

Parameter	Property value	Point value
Percent canopy cover	100	0
Percent shrub and herbaceous (undisturbed)	95	0
Percent lawn, impervious, and other surfaces	5	0
Number of buildings and other human structures	0	0
Presence/ Absence of lawn or soil sloping to lake	0	0
Presence/Absence of bare soil deposits	0	0
Presence/ Absence of bare sand deposits	0	0

# Management Recommendations:

Parcel number: 010-4471-08-000

Total Score: 0

Potential: None

Parameter	Property value	Point value
Percent canopy cover	100	0
Percent shrub and herbaceous (undisturbed)	95	0
Percent lawn, impervious, and other surfaces	5	0
Number of buildings and other human structures	0	0
Presence/ Absence of lawn or soil sloping to lake	0	0
Presence/Absence of bare soil deposits	0	0
Presence/ Absence of bare sand deposits	0	0

# Management Recommendations:

Parcel number: 010-4471-09-000

Total Score: 0

Potential: None

Parameter	Property value	Point value
Percent canopy cover	100	0
Percent shrub and herbaceous (undisturbed)	100	0
Percent lawn, impervious, and other surfaces	0	0
Number of buildings and other human structures	0	0
Presence/ Absence of lawn or soil sloping to lake	0	0
Presence/Absence of bare soil deposits	0	0
Presence/ Absence of bare sand deposits	0	0

# Management Recommendations:

Parcel number: 010-4471-10-000

Total Score: 0

Potential: None

Parameter	Property value	Point value
Percent canopy cover	100	0
Percent shrub and herbaceous (undisturbed)	95	0
Percent lawn, impervious, and other surfaces	5	0
Number of buildings and other human structures	0	0
Presence/ Absence of lawn or soil sloping to lake	0	0
Presence/Absence of bare soil deposits	0	0
Presence/ Absence of bare sand deposits	0	0

# Management Recommendations:

Parcel number: 010-4471-11-000

Total Score: 0

Potential: None

Parameter	Property value	Point value
Percent canopy cover	100	0
Percent shrub and herbaceous (undisturbed)	100	0
Percent lawn, impervious, and other surfaces	0	0
Number of buildings and other human structures	0	0
Presence/ Absence of lawn or soil sloping to lake	0	0
Presence/Absence of bare soil deposits	0	0
Presence/ Absence of bare sand deposits	0	0

# Management Recommendations:

Parcel number: 010-4471-12-000

Total Score: 0

Potential: None

Parameter	Property value	Point value
Percent canopy cover	100	0
Percent shrub and herbaceous (undisturbed)	100	0
Percent lawn, impervious, and other surfaces	0	0
Number of buildings and other human structures	0	0
Presence/ Absence of lawn or soil sloping to lake	0	0
Presence/Absence of bare soil deposits	0	0
Presence/ Absence of bare sand deposits	0	0

# Management Recommendations:

Parcel number: 010-4471-14-000

Total Score: 0

Potential: None

Parameter	Property value	Point value
Percent canopy cover	100	0
Percent shrub and herbaceous (undisturbed)	100	0
Percent lawn, impervious, and other surfaces	0	0
Number of buildings and other human structures	0	0
Presence/ Absence of lawn or soil sloping to lake	0	0
Presence/Absence of bare soil deposits	0	0
Presence/ Absence of bare sand deposits	0	0

## Management Recommendations:

Parcel number: 010-4471-15-000

Total Score: 0

Potential: None

Parameter	Property value	Point value
Percent canopy cover	100	0
Percent shrub and herbaceous (undisturbed)	100	0
Percent lawn, impervious, and other surfaces	0	0
Number of buildings and other human structures	0	0
Presence/ Absence of lawn or soil sloping to lake	0	0
Presence/Absence of bare soil deposits	0	0
Presence/ Absence of bare sand deposits	0	0

# Management Recommendations:

Parcel number: 010-4471-17-000

Total Score: 0

Potential: None

Parameter	Property value	Point value
Percent canopy cover	100	0
Percent shrub and herbaceous (undisturbed)	95	0
Percent lawn, impervious, and other surfaces	5	0
Number of buildings and other human structures	0	0
Presence/ Absence of lawn or soil sloping to lake	0	0
Presence/Absence of bare soil deposits	0	0
Presence/ Absence of bare sand deposits	0	0

# Management Recommendations:

Parcel number: 010-4471-18-000

Total Score: 0

Potential: None

Parameter	Property value	Point value
Percent canopy cover	100	0
Percent shrub and herbaceous (undisturbed)	100	0
Percent lawn, impervious, and other surfaces	0	0
Number of buildings and other human structures	0	0
Presence/ Absence of lawn or soil sloping to lake	0	0
Presence/Absence of bare soil deposits	0	0
Presence/ Absence of bare sand deposits	0	0

# Management Recommendations:

Parcel number: 010-4471-19-000

Total Score: 0

Potential: None

Parameter	Property value	Point value
Percent canopy cover	100	0
Percent shrub and herbaceous (undisturbed)	95	0
Percent lawn, impervious, and other surfaces	5	0
Number of buildings and other human structures	0	0
Presence/ Absence of lawn or soil sloping to lake	0	0
Presence/Absence of bare soil deposits	0	0
Presence/ Absence of bare sand deposits	0	0

# Management Recommendations:

Parcel number: 010-4471-20-000

Total Score: 1

Potential: None

Parameter	Property value	Point value
Percent canopy cover	65	1
Percent shrub and herbaceous (undisturbed)	95	0
Percent lawn, impervious, and other surfaces	5	0
Number of buildings and other human structures	0	0
Presence/ Absence of lawn or soil sloping to lake	0	0
Presence/Absence of bare soil deposits	0	0
Presence/ Absence of bare sand deposits	0	0

# Management Recommendations:

Parcel number: 010-4471-24-000

Total Score: 0

Potential: None

Parameter	Property value	Point value
Percent canopy cover	100	0
Percent shrub and herbaceous (undisturbed)	100	0
Percent lawn, impervious, and other surfaces	0	0
Number of buildings and other human structures	0	0
Presence/ Absence of lawn or soil sloping to lake	0	0
Presence/Absence of bare soil deposits	0	0
Presence/ Absence of bare sand deposits	0	0

# Management Recommendations:

Parcel number: 010-4471-25-000

Total Score: 0

Potential: None

Parameter	Property value	Point value
Percent canopy cover	100	0
Percent shrub and herbaceous (undisturbed)	95	0
Percent lawn, impervious, and other surfaces	5	0
Number of buildings and other human structures	0	0
Presence/ Absence of lawn or soil sloping to lake	0	0
Presence/Absence of bare soil deposits	0	0
Presence/ Absence of bare sand deposits	0	0

# Management Recommendations:

Parcel number: 010-4471-27-000

Total Score: 0

Potential: None

Parameter	Property value	Point value
Percent canopy cover	100	0
Percent shrub and herbaceous (undisturbed)	100	0
Percent lawn, impervious, and other surfaces	0	0
Number of buildings and other human structures	0	0
Presence/ Absence of lawn or soil sloping to lake	0	0
Presence/Absence of bare soil deposits	0	0
Presence/ Absence of bare sand deposits	0	0

# Management Recommendations:

Parcel number: 010-4471-28-000

Total Score: 0

Potential: None

Parameter	Property value	Point value
Percent canopy cover	85	0
Percent shrub and herbaceous (undisturbed)	85	0
Percent lawn, impervious, and other surfaces	15	0
Number of buildings and other human structures	0	0
Presence/ Absence of lawn or soil sloping to lake	0	0
Presence/Absence of bare soil deposits	0	0
Presence/ Absence of bare sand deposits	0	0

# Management Recommendations:

Parcel number: 010-4471-29-000

Total Score: 0

Potential: None

Parameter	Property value	Point value
Percent canopy cover	100	0
Percent shrub and herbaceous (undisturbed)	90	0
Percent lawn, impervious, and other surfaces	10	0
Number of buildings and other human structures	0	0
Presence/ Absence of lawn or soil sloping to lake	0	0
Presence/Absence of bare soil deposits	0	0
Presence/ Absence of bare sand deposits	0	0

## Management Recommendations:

Parcel number: 010-4471-30-000

Total Score: 0

Potential: None

Parameter	Property value	Point value
Percent canopy cover	100	0
Percent shrub and herbaceous (undisturbed)	85	0
Percent lawn, impervious, and other surfaces	15	0
Number of buildings and other human structures	0	0
Presence/ Absence of lawn or soil sloping to lake	0	0
Presence/Absence of bare soil deposits	0	0
Presence/ Absence of bare sand deposits	0	0

## Management Recommendations:

Parcel number: 010-4471-31-000

Total Score: 0

Potential: None

Parameter	Property value	Point value
Percent canopy cover	95	0
Percent shrub and herbaceous (undisturbed)	95	0
Percent lawn, impervious, and other surfaces	5	0
Number of buildings and other human structures	0	0
Presence/ Absence of lawn or soil sloping to lake	0	0
Presence/Absence of bare soil deposits	0	0
Presence/ Absence of bare sand deposits	0	0

# Management Recommendations:

Parcel number: 010-4471-32-000

Total Score: 0

Potential: None

Parameter	Property value	Point value
Percent canopy cover	100	0
Percent shrub and herbaceous (undisturbed)	100	0
Percent lawn, impervious, and other surfaces	0	0
Number of buildings and other human structures	0	0
Presence/ Absence of lawn or soil sloping to lake	0	0
Presence/Absence of bare soil deposits	0	0
Presence/ Absence of bare sand deposits	0	0

# Management Recommendations:

Parcel number: 010-4471-33-000

Total Score: 0

Potential: None

Parameter	Property value	Point value
Percent canopy cover	100	0
Percent shrub and herbaceous (undisturbed)	100	0
Percent lawn, impervious, and other surfaces	0	0
Number of buildings and other human structures	0	0
Presence/ Absence of lawn or soil sloping to lake	0	0
Presence/Absence of bare soil deposits	0	0
Presence/ Absence of bare sand deposits	0	0

# Management Recommendations:

Parcel number: 010-4471-34-000

Total Score: 0

Potential: None

Parameter	Property value	Point value
Percent canopy cover	100	0
Percent shrub and herbaceous (undisturbed)	95	0
Percent lawn, impervious, and other surfaces	5	0
Number of buildings and other human structures	0	0
Presence/ Absence of lawn or soil sloping to lake	0	0
Presence/Absence of bare soil deposits	0	0
Presence/ Absence of bare sand deposits	0	0

## Management Recommendations:

Parcel number: 010-4471-35-000

Total Score: 1

Potential: None

Parameter	Property value	Point value
Percent canopy cover	90	0
Percent shrub and herbaceous (undisturbed)	90	0
Percent lawn, impervious, and other surfaces	10	0
Number of buildings and other human structures	0	0
Presence/ Absence of lawn or soil sloping to lake	1	1
Presence/Absence of bare soil deposits	0	0
Presence/ Absence of bare sand deposits	0	0

# Management Recommendations:

Parcel number: 010-4471-36-000

Total Score: 0

Potential: None

Parameter	Property value	Point value
Percent canopy cover	100	0
Percent shrub and herbaceous (undisturbed)	95	0
Percent lawn, impervious, and other surfaces	5	0
Number of buildings and other human structures	0	0
Presence/ Absence of lawn or soil sloping to lake	0	0
Presence/Absence of bare soil deposits	0	0
Presence/ Absence of bare sand deposits	0	0

# Management Recommendations:

Monitor for and remove invasive species. Opportunity

Parcel number: 010-4471-38-000

Total Score: 0

Potential: None

Parameter	Property value	Point value
Percent canopy cover	70	0
Percent shrub and herbaceous (undisturbed)	95	0
Percent lawn, impervious, and other surfaces	5	0
Number of buildings and other human structures	0	0
Presence/ Absence of lawn or soil sloping to lake	0	0
Presence/Absence of bare soil deposits	0	0
Presence/ Absence of bare sand deposits	0	0

# Management Recommendations:

Parcel number: 010-4471-39-000

Total Score: 1

Potential: None

Parameter	Property value	Point value
Percent canopy cover	90	0
Percent shrub and herbaceous (undisturbed)	90	0
Percent lawn, impervious, and other surfaces	10	0
Number of buildings and other human structures	0	0
Presence/ Absence of lawn or soil sloping to lake	1	1
Presence/Absence of bare soil deposits	0	0
Presence/ Absence of bare sand deposits	0	0

# Management Recommendations:

Parcel number: 010-4471-40-000

Total Score: 0

Potential: None

Parameter	Property value	Point value
Percent canopy cover	100	0
Percent shrub and herbaceous (undisturbed)	95	0
Percent lawn, impervious, and other surfaces	5	0
Number of buildings and other human structures	0	0
Presence/ Absence of lawn or soil sloping to lake	0	0
Presence/Absence of bare soil deposits	0	0
Presence/ Absence of bare sand deposits	0	0

# Management Recommendations:

Parcel number: 010-4471-41-000

Total Score: 0

Potential: None

Parameter	Property value	Point value
Percent canopy cover	100	0
Percent shrub and herbaceous (undisturbed)	100	0
Percent lawn, impervious, and other surfaces	0	0
Number of buildings and other human structures	0	0
Presence/ Absence of lawn or soil sloping to lake	0	0
Presence/Absence of bare soil deposits	0	0
Presence/ Absence of bare sand deposits	0	0

# Management Recommendations:

Parcel number: 010-4471-43-000

Total Score: 0

Potential: None

Parameter	Property value	Point value
Percent canopy cover	100	0
Percent shrub and herbaceous (undisturbed)	95	0
Percent lawn, impervious, and other surfaces	5	0
Number of buildings and other human structures	0	0
Presence/ Absence of lawn or soil sloping to lake	0	0
Presence/Absence of bare soil deposits	0	0
Presence/ Absence of bare sand deposits	0	0

# Management Recommendations:

Parcel number: 010-4471-44-000

Total Score: 1

Potential: None

Parameter	Property value	Point value
Percent canopy cover	95	0
Percent shrub and herbaceous (undisturbed)	90	0
Percent lawn, impervious, and other surfaces	10	0
Number of buildings and other human structures	0	0
Presence/ Absence of lawn or soil sloping to lake	1	1
Presence/Absence of bare soil deposits	0	0
Presence/ Absence of bare sand deposits	0	0

# Management Recommendations:

Parcel number: 010-4471-45-000

Total Score: 0

Potential: None

Parameter	Property value	Point value
Percent canopy cover	100	0
Percent shrub and herbaceous (undisturbed)	80	0
Percent lawn, impervious, and other surfaces	20	0
Number of buildings and other human structures	0	0
Presence/ Absence of lawn or soil sloping to lake	0	0
Presence/Absence of bare soil deposits	0	0
Presence/ Absence of bare sand deposits	0	0

# Management Recommendations:

Parcel number: 010-4471-47-000

Total Score: 1

Potential: None

Parameter	Property value	Point value
Percent canopy cover	100	0
Percent shrub and herbaceous (undisturbed)	90	0
Percent lawn, impervious, and other surfaces	10	0
Number of buildings and other human structures	1	1
Presence/ Absence of lawn or soil sloping to lake	0	0
Presence/Absence of bare soil deposits	0	0
Presence/ Absence of bare sand deposits	0	0

# Management Recommendations:

Parcel number: 010-4471-49-000

Total Score: 0

Potential: None

Parameter	Property value	Point value
Percent canopy cover	95	0
Percent shrub and herbaceous (undisturbed)	80	0
Percent lawn, impervious, and other surfaces	20	0
Number of buildings and other human structures	0	0
Presence/ Absence of lawn or soil sloping to lake	0	0
Presence/Absence of bare soil deposits	0	0
Presence/ Absence of bare sand deposits	0	0

# Management Recommendations:

Parcel number: 010-4471-50-000

Total Score: 0

Potential: None

Parameter	Property value	Point value
Percent canopy cover	100	0
Percent shrub and herbaceous (undisturbed)	90	0
Percent lawn, impervious, and other surfaces	10	0
Number of buildings and other human structures	0	0
Presence/ Absence of lawn or soil sloping to lake	0	0
Presence/Absence of bare soil deposits	0	0
Presence/ Absence of bare sand deposits	0	0

# Management Recommendations:

Parcel number: 010-4471-51-000

Total Score: 0

Potential: None

Parameter	Property value	Point value
Percent canopy cover	100	0
Percent shrub and herbaceous (undisturbed)	100	0
Percent lawn, impervious, and other surfaces	0	0
Number of buildings and other human structures	0	0
Presence/ Absence of lawn or soil sloping to lake	0	0
Presence/Absence of bare soil deposits	0	0
Presence/ Absence of bare sand deposits	0	0

# Management Recommendations:

Parcel number: 010-4530-06-000

Total Score: 1

Potential: None

Parameter	Property value	Point value
Percent canopy cover	100	0
Percent shrub and herbaceous (undisturbed)	90	0
Percent lawn, impervious, and other surfaces	10	0
Number of buildings and other human structures	1	1
Presence/ Absence of lawn or soil sloping to lake	0	0
Presence/Absence of bare soil deposits	0	0
Presence/ Absence of bare sand deposits	0	0

# Management Recommendations:

Parcel number: 010-4538-05-000

Total Score: 0

Potential: None

Parameter	Property value	Point value
Percent canopy cover	90	0
Percent shrub and herbaceous (undisturbed)	100	0
Percent lawn, impervious, and other surfaces	0	0
Number of buildings and other human structures	0	0
Presence/ Absence of lawn or soil sloping to lake	0	0
Presence/Absence of bare soil deposits	0	0
Presence/ Absence of bare sand deposits	0	0

# Management Recommendations:

Parcel number: 010-4538-07-000

Total Score: 0

Potential: None

Parameter	Property value	Point value
Percent canopy cover	100	0
Percent shrub and herbaceous (undisturbed)	100	0
Percent lawn, impervious, and other surfaces	0	0
Number of buildings and other human structures	0	0
Presence/ Absence of lawn or soil sloping to lake	0	0
Presence/Absence of bare soil deposits	0	0
Presence/ Absence of bare sand deposits	0	0

# Management Recommendations:

Parcel number: 010-4538-08-000

Total Score: 0

Potential: None

Parameter	Property value	Point value
Percent canopy cover	100	0
Percent shrub and herbaceous (undisturbed)	95	0
Percent lawn, impervious, and other surfaces	5	0
Number of buildings and other human structures	0	0
Presence/ Absence of lawn or soil sloping to lake	0	0
Presence/Absence of bare soil deposits	0	0
Presence/ Absence of bare sand deposits	0	0

#### Management Recommendations:

Parcel number: 010-4538-09-000

Total Score: 0

Potential: None

Parameter	Property value	Point value
Percent canopy cover	100	0
Percent shrub and herbaceous (undisturbed)	95	0
Percent lawn, impervious, and other surfaces	5	0
Number of buildings and other human structures	0	0
Presence/ Absence of lawn or soil sloping to lake	0	0
Presence/Absence of bare soil deposits	0	0
Presence/ Absence of bare sand deposits	0	0

# Management Recommendations:

Parcel number: 010-4538-11-000

Total Score: 0

Potential: None

Parameter	Property value	Point value
Percent canopy cover	90	0
Percent shrub and herbaceous (undisturbed)	90	0
Percent lawn, impervious, and other surfaces	10	0
Number of buildings and other human structures	0	0
Presence/ Absence of lawn or soil sloping to lake	0	0
Presence/Absence of bare soil deposits	0	0
Presence/ Absence of bare sand deposits	0	0

# Management Recommendations:

Parcel number: 010-4538-13-000

Total Score: 0

Potential: None

Parameter	Property value	Point value
Percent canopy cover	70	0
Percent shrub and herbaceous (undisturbed)	95	0
Percent lawn, impervious, and other surfaces	5	0
Number of buildings and other human structures	0	0
Presence/ Absence of lawn or soil sloping to lake	0	0
Presence/Absence of bare soil deposits	0	0
Presence/ Absence of bare sand deposits	0	0

# Management Recommendations:

Parcel number: 010-4538-14-000

Total Score: 0

Potential: None

Parameter	Property value	Point value
Percent canopy cover	90	0
Percent shrub and herbaceous (undisturbed)	90	0
Percent lawn, impervious, and other surfaces	10	0
Number of buildings and other human structures	0	0
Presence/ Absence of lawn or soil sloping to lake	0	0
Presence/Absence of bare soil deposits	0	0
Presence/ Absence of bare sand deposits	0	0

# Management Recommendations:

Parcel number: 010-4538-15-000

Total Score: 0

Potential: None

Parameter	Property value	Point value
Percent canopy cover	100	0
Percent shrub and herbaceous (undisturbed)	100	0
Percent lawn, impervious, and other surfaces	0	0
Number of buildings and other human structures	0	0
Presence/ Absence of lawn or soil sloping to lake	0	0
Presence/Absence of bare soil deposits	0	0
Presence/ Absence of bare sand deposits	0	0

# Management Recommendations:

Parcel number: 010-4538-19-000

Total Score: 1

Potential: None

Parameter	Property value	Point value
Percent canopy cover	40	1
Percent shrub and herbaceous (undisturbed)	85	0
Percent lawn, impervious, and other surfaces	15	0
Number of buildings and other human structures	0	0
Presence/ Absence of lawn or soil sloping to lake	0	0
Presence/Absence of bare soil deposits	0	0
Presence/ Absence of bare sand deposits	0	0

#### Management Recommendations:

Parcel number: 010-4538-20-000

Total Score: 0

Potential: None

Parameter	Property value	Point value
Percent canopy cover	100	0
Percent shrub and herbaceous (undisturbed)	95	0
Percent lawn, impervious, and other surfaces	5	0
Number of buildings and other human structures	0	0
Presence/ Absence of lawn or soil sloping to lake	0	0
Presence/Absence of bare soil deposits	0	0
Presence/ Absence of bare sand deposits	0	0

#### Management Recommendations:

Parcel number: 010-4538-21-000

Total Score: 0

Potential: None

Parameter	Property value	Point value
Percent canopy cover	100	0
Percent shrub and herbaceous (undisturbed)	100	0
Percent lawn, impervious, and other surfaces	0	0
Number of buildings and other human structures	0	0
Presence/ Absence of lawn or soil sloping to lake	0	0
Presence/Absence of bare soil deposits	0	0
Presence/ Absence of bare sand deposits	0	0

#### Management Recommendations:

Parcel number: 010-4538-22-000

Total Score: 0

Potential: None

Parameter	Property value	Point value
Percent canopy cover	100	0
Percent shrub and herbaceous (undisturbed)	95	0
Percent lawn, impervious, and other surfaces	5	0
Number of buildings and other human structures	0	0
Presence/ Absence of lawn or soil sloping to lake	0	0
Presence/Absence of bare soil deposits	0	0
Presence/ Absence of bare sand deposits	0	0

# Management Recommendations:

Parcel number: 010-4538-23-000

Total Score: 0

Potential: None

Parameter	Property value	Point value
Percent canopy cover	100	0
Percent shrub and herbaceous (undisturbed)	95	0
Percent lawn, impervious, and other surfaces	5	0
Number of buildings and other human structures	0	0
Presence/ Absence of lawn or soil sloping to lake	0	0
Presence/Absence of bare soil deposits	0	0
Presence/ Absence of bare sand deposits	0	0

#### Management Recommendations:

Parcel number: 010-4538-24-000

Total Score: 1

Potential: None

Parameter	Property value	Point value
Percent canopy cover	100	0
Percent shrub and herbaceous (undisturbed)	90	0
Percent lawn, impervious, and other surfaces	10	0
Number of buildings and other human structures	1	1
Presence/ Absence of lawn or soil sloping to lake	0	0
Presence/Absence of bare soil deposits	0	0
Presence/ Absence of bare sand deposits	0	0

# Management Recommendations:

Parcel number: 010-4538-25-000

Total Score: 0

Potential: None

Parameter	Property value	Point value
Percent canopy cover	100	0
Percent shrub and herbaceous (undisturbed)	90	0
Percent lawn, impervious, and other surfaces	10	0
Number of buildings and other human structures	0	0
Presence/ Absence of lawn or soil sloping to lake	0	0
Presence/Absence of bare soil deposits	0	0
Presence/ Absence of bare sand deposits	0	0

# Management Recommendations:

Parcel number: 010-4538-26-000

Total Score: 0

Potential: None

Parameter	Property value	Point value
Percent canopy cover	100	0
Percent shrub and herbaceous (undisturbed)	90	0
Percent lawn, impervious, and other surfaces	10	0
Number of buildings and other human structures	0	0
Presence/ Absence of lawn or soil sloping to lake	0	0
Presence/Absence of bare soil deposits	0	0
Presence/ Absence of bare sand deposits	0	0

#### Management Recommendations:

Parcel number: 010-4538-27-000

Total Score: 0

Potential: None

Parameter	Property value	Point value
Percent canopy cover	95	0
Percent shrub and herbaceous (undisturbed)	85	0
Percent lawn, impervious, and other surfaces	15	0
Number of buildings and other human structures	0	0
Presence/ Absence of lawn or soil sloping to lake	0	0
Presence/Absence of bare soil deposits	0	0
Presence/ Absence of bare sand deposits	0	0

# Management Recommendations:

Parcel number: 010-4538-28-000

Total Score: 0

Potential: None

Parameter	Property value	Point value
Percent canopy cover	100	0
Percent shrub and herbaceous (undisturbed)	95	0
Percent lawn, impervious, and other surfaces	5	0
Number of buildings and other human structures	0	0
Presence/ Absence of lawn or soil sloping to lake	0	0
Presence/Absence of bare soil deposits	0	0
Presence/ Absence of bare sand deposits	0	0

#### Management Recommendations:

Parcel number: 010-4538-29-000

Total Score: 0

Potential: None

Parameter	Property value	Point value
Percent canopy cover	100	0
Percent shrub and herbaceous (undisturbed)	95	0
Percent lawn, impervious, and other surfaces	5	0
Number of buildings and other human structures	0	0
Presence/ Absence of lawn or soil sloping to lake	0	0
Presence/Absence of bare soil deposits	0	0
Presence/ Absence of bare sand deposits	0	0

#### Management Recommendations:

Parcel number: 010-4538-31-000

Total Score: 0

Potential: None

Parameter	Property value	Point value
Percent canopy cover	100	0
Percent shrub and herbaceous (undisturbed)	95	0
Percent lawn, impervious, and other surfaces	5	0
Number of buildings and other human structures	0	0
Presence/ Absence of lawn or soil sloping to lake	0	0
Presence/Absence of bare soil deposits	0	0
Presence/ Absence of bare sand deposits	0	0

# Management Recommendations:

Parcel number: 010-4538-32-000

Total Score: 0

Potential: None

Parameter	Property value	Point value
Percent canopy cover	100	0
Percent shrub and herbaceous (undisturbed)	100	0
Percent lawn, impervious, and other surfaces	0	0
Number of buildings and other human structures	0	0
Presence/ Absence of lawn or soil sloping to lake	0	0
Presence/Absence of bare soil deposits	0	0
Presence/ Absence of bare sand deposits	0	0

# Management Recommendations:

Parcel number: 010-4538-33-000

Total Score: 0

Potential: None

Parameter	Property value	Point value
Percent canopy cover	95	0
Percent shrub and herbaceous (undisturbed)	85	0
Percent lawn, impervious, and other surfaces	15	0
Number of buildings and other human structures	0	0
Presence/ Absence of lawn or soil sloping to lake	0	0
Presence/Absence of bare soil deposits	0	0
Presence/ Absence of bare sand deposits	0	0

# Management Recommendations:

Parcel number: 010-4538-34-000

Total Score: 0

Potential: None

Parameter	Property value	Point value
Percent canopy cover	100	0
Percent shrub and herbaceous (undisturbed)	95	0
Percent lawn, impervious, and other surfaces	5	0
Number of buildings and other human structures	0	0
Presence/ Absence of lawn or soil sloping to lake	0	0
Presence/Absence of bare soil deposits	0	0
Presence/ Absence of bare sand deposits	0	0

#### Management Recommendations:

Parcel number: 010-4538-54-000

Total Score: 0

Potential: None

Parameter	Property value	Point value
Percent canopy cover	100	0
Percent shrub and herbaceous (undisturbed)	100	0
Percent lawn, impervious, and other surfaces	0	0
Number of buildings and other human structures	0	0
Presence/ Absence of lawn or soil sloping to lake	0	0
Presence/Absence of bare soil deposits	0	0
Presence/ Absence of bare sand deposits	0	0

# Management Recommendations:

#### Lake Management Best Practices (Healthy Lakes Initiative)

The Healthy Lakes Initiative is a program that has been set up by the WDNR to provide support through information and grant funding to small scale projects that will help improve both shoreline habitat and lake health. The grants available for these projects are intended for fairly small, inexpensive projects, so there is \$1000 limit in grant funding per project. This program is focused on helping individual property owners improve their shoreline. There are five projects that are eligible for Healthy Lakes Grants. The projects that qualify for these grants are installing fish sticks, rain gardens, native plantings, diversions, and rock infiltrations.

**Fish sticks** (Figure 2) is taking trees from inland, and installing them in the lake to mimic shore trees that will eventually fall into the lake. The trees used must be taken from a minimum of 35 feet inland and are then secured to the shore with cables for approximately 3 years. This provides habitat for fish, birds, and many other animals. In addition to providing habitat, fish sticks help protect the shoreline from bank erosion. Fish sticks project costs range anywhere from \$100 to \$1000, averaging about \$500. These are very low maintenance because it is only necessary to occasionally check the cables to ensure they are secure. This practice would work well for almost any of the developed parcels on the flowage.



Figure 2: Fishsticks installation (left) and after ice out (right).

Rain gardens (Figure 3) are shallow depressions that contain loose soil and native plants. These are intended to capture the runoff, allowing the water to be filtered, naturally through the ground instead of flowing directly into the lake. Rain gardens are designed to allow the rainwater to soak into the ground with 1-2 days, to prevent any of the issues created by standing water. The project cost for rain garden range anywhere from \$500 to \$9,500, but this is very dependent on the size of the rain garden. The maintenance is fairly low, only requiring watering for about two weeks, until the plants have established, and weeding is occasionally needed during the first year. This project is best suited to parcels on a smaller incline to catch rainwater runoff that would otherwise run into the lake.



Figure 3: Rain Garden Installation (Left) and Upon Completion (Right)

Native plantings (Figure 4) are intended to establish a buffer zone between the developed portion of a parcel and the lake. The buffer helps filter and slow rainwater runoff so much of it filters into the ground. This buffer zone is created by changing a strip of turf grass, at least ten feet wide, along the shoreline to a natural area composed of native shoreline plants. Similar to rain gardens, these are fairly low maintenance requiring water only until the plants have become established. The only ongoing maintenance is the removal of any invasive species that find their way into the planting. On average, native plantings cost around \$1000. This project will work for almost any developed parcel that does not have a sand beach as the primary frontage.



Figure 4: Completed Native Planting (Photo from HealthyLakesWI.com)

**Diversions** (Figure 5) are placed across a sloping path or driveway to divert runoff water to an area where it can be absorbed into the ground instead of flowing directly into the lake. In addition to helping improve lake health, these can also reduce the effects of erosion on the paths that the diversions are installed on. Diversions are created by entrenching a log or creating a small earthen berm approximately 30 degrees from the angle of the slope. The cost

of these range anywhere from \$25 to \$3,750, but the average diversion costs \$200. These are very low maintenance, and only require some debris removal that could get stuck in the diversion and occasionally ensuring everything is still secure and in place. This practice does not work well for the purposes of this particular survey, but it is mentioned here as a nod to projects that could be completed further inland than this survey was meant to assess.



Figure 5: Completed Diversion (Photo from HealthyLakesWl.com)

Rock infiltrations (Figure 6) are meant for relatively low traffic areas as a way to catch rainwater runoff and divert it into the ground. These consist of a pit which is no more than five feet deep. This pit is lined with filter fabric and filled with small rock. More filter fabric is placed on top and larger rock is then placed over that to hold everything in place. These range in price from \$500 to \$9,500, on average costing \$3800. This requires some maintenance to function properly. It is necessary to remove any debris such as leaves or pine needles that may collect. It is also necessary to occasionally clean out the rock as it collects sediment. This works well around building that can be seen in the riparian zone. The rock infiltrations allow for rainwater coming off of the roof to be collected and filtered without damaging the building it surrounds.

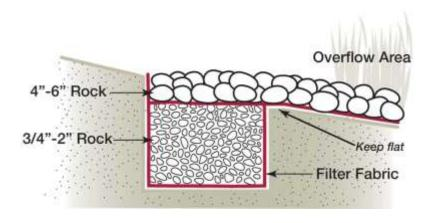


Figure 6: Rock Infiltration Set-up

#### Example Parcels (Not From Red Cedar Lake)

These parcels are simply meant to give property owners an idea of property owners who are able to make the most of their lakefront property while still having very little negative impact on the lake itself.



Figure 7: Developed Parcels with a "No Potential" Ranking

The properties shown in Figure 7 have been assessed with the same protocol as the properties surrounding the Minong Flowage, and have received potential rankings of 'None.' Each property is a little different, but in each parcel, the majority of the land within the riparian zone is comprised of undisturbed, native vegetation. The parcels that are level have some manicured lawn within that zone, but this is treated more like a well-maintained trail. For parcels with a steep slope, having a trail or stairway down to the lake while leaving the rest of the area as native vegetation works best. Not only is this the most lake-friendly approach, but the maintenance and general upkeep of this area becomes much safer, easier, and cost effective.

# Alphabetical Index of Parcel Numbers and Owners-Washburn Co.

PARCELID	OWNERNME1	OWNERNME2
5428	DONALD S BOUTELLE	
5429	DONALD S BOUTELLE	
5437	ERIC J GETTEN	STACY L GETTEN
5423	LINDA J BANG TRUST	CHARLES H BANG TRUST
5433	MARCIA S JONES TRUST	
5434	MARCIA S JONES TRUST	
5435	MARCIA S JONES TRUST	
5422	MICHAEL ERICKSON	JULIE ERICKSON
5430	PAUL E LANGE	MICHELLE L LANGE
5432	RICHARD W MALAISE	LINDA A MALAISE
5431	ROBERT G RUDE	KATHLEEN M RUDE
5424	ROBERT W PETERSON	JENIFER P PETERSON
5427	ROLF D KLEVEN	BARBARA A KLEVEN
5421	RUSSELL S NYQUIST	MARJORIE L NYQUIST
5417	SCOTT S NYQUIST TRUST	
5420	SCOTT S NYQUIST TRUST	
5419	SCOTT S NYQUIST TRUST	
COMMON		
AREA		

# Alphabetical Index of Parcel Numbers and Owners-Barron Co.

PARCELID	OWNERNME1	OWNERNME2
	DANIEL J & SHARON K HELWIG JOINT	
010-4144-04-000	REVOCABLE TRUST	
010-4144-03-000	RICHARD E & REGINA M BALLOU	
010-4144-02-000	DOROTHY G HARMS	STACY LEIGH HARMS
010-4222-14-000	DOROTHY G HARMS	
010-4222-12-000	DONALD M & MARY LOU LEWIS	
010-4222-11-000	JAMES M & KIM R ELVECROG	
010-4222-10-000	KEITH M & ROBIN M STELLER	
010-4222-09-000	JUDY KNIGHT	
010-4222-08-000	JAMES TIMOTHY &JOAN MARY LYM	ZACHERY D & MARY S ADAMS
010-4222-07-000	RONALD L & CONSTANCE J LARSON	
010-4222-06-000	LYLE C JASPERSON	
010-4222-05-000	RICHARD L JASPERSON TRUST	
010-4222-04-000	ROGER A & PATRICIA L ANDERSON	
010-4222-02-000	ROGER A & PATRICIA L ANDERSON	
010-1500-46-000	BENJAMIN M HANVELT	
010-1500-45-000	PHILIP J JR & EILEEN R MC CAULEY	
010-1500-44-000	DANIEL M & MICHELLE R ELLEFSON	
010-1500-43-000	DANIEL M & MICHELLE R ELLEFSON	
010-1500-47-000	GERALD C & CLAUDIA J GARBE	

010-1500-40-000	DAWN R CATTERSON	
010-1500-41-000	DAVID A & MARYHELEN M DREW	
010-2700-23-000	MICHAEL ROBERT TRAWIN	CINDY MARIE HENRIKSON
010-2600-10-125	MITCHELL J & JEANNE FARRELL	
010-2700-13-000	PETER J KUECHLE	
010-2700-13-020	LARRY G & KAREN F SCHROEDER	
010-2700-13-025	LARRY G & KAREN F SCHROEDER	
010-2700-03-010	LARRY G & KAREN F SCHROEDER	
010-2700-03-060	ML HOLST LLC	
010-2700-03-050	ALAN G & MARY E EWERT	
010-2700-03-040	ALAN J & BARBARA J TENNESSEN	
010-2700-03-030	PAUL W & AUDREY A MILLER	
010-2700-03-020	JAMES G & NANCY A WILLIS	
010-2700-02-190	RONALD J & MARY J OVANS	
010-2700-02-180	ALAN M & ANN M ANDERSON	
010-2700-02-170	CHARLES D & NANCY J BRUNS	
010-2700-02-122	STEVEN M & CYNTHEA L ARNDT	
010-2700-02-111	PATRICIA A MUCK	
010-2700-02-166	BRET L MEREDITH	TERRAL W LAWSON
010-2700-02-155	R SCOTT RULE	
010-2700-02-133	DAVID R & NANCY L KEELER	
	MICHAEL & JUDITH MOLLERUS JOINT	
010-2200-02-016	REVOCABLE TRUST AGREEMENT	
010-2200-02-111	RANDY D & NANNETTE A LEYH	
010-2200-02-101	JOHN K & REBECCA J SCHMIDT	
010-2200-02-099	JANICE E TARNOW	
010-2200-02-088	DAVID S & KATHLEEN R TOAY	
010-2200-02-077	CLAIR J & DONNA M MOELLER	
010-2200-02-066	JOHN & MICHELE GROSSER	
010-2200-02-055	JOANNE A ROBERTSON TRUSTEE	
010-2200-02-044	JOANNE A ROBERTSON TRUSTEE	
010-2300-06-020	DENNIS & NORA KRAUSE	
010-2300-06-010	ROGER S & KATHLEEN M MENK	
010-2300-07-000	LOCH LOMOND BEACH CLUB INC	
010-4405-16-000	LOCH LOMOND BEACH CLUB INC	
010-4405-14-000	DIEGEL LIVING TRUST	
010-4405-13-000	GARY M & BONNIE M PETERSON	
010-4405-12-000	EDWIN L & STACY D RURUP	
010 4405 44 000	JOHN WILLIAM PARKOS JR	
010-4405-11-000	REVOCABLE LIVING TRUST	
010-4405-10-000	PAUL C HIMMLER	
010-4405-09-000	DANIEL M & LINDA S CLARK III	
010-4405-08-000	BRETT W & TERRYL A HEINLEIN CHARLES M & HELEN B PECHMAN	
010-4405-07-000	CHARLES M & HELEN B PECHMAN   REVOCABLE TRUST	
010-4405-06-000	DOUGLAS D & BARBARA A FISCHER	
010-4405-05-000	CLIFFORD & ALICE M STANFORD	
010-4405-04-000	PHIL G & COLLEEN M STEHR	KENNETH O LARSON
010-4405-03-000	KEVIN & QI LINDERMAN	RESIDENT OF TROOM
010 7700-00-000	NEVIN & QLEINDERWAN	

010 4255 05 000	PARRON COLINITY	
010-4355-95-000	BARRON COUNTY	
010-4355-91-000	NEIL J & JUDITH C JOHNSON	
010-4355-90-000	EDWIN R & SHIRLEY A JOHNSON	
010-4355-89-000	FRANK J & DEBRA B HELQUIST	
010-4355-68-000	WADE E & SUZANNE R NOLTE	
010-4355-69-000	WADE E & SUZANNE R NOLTE	
010-4355-71-000	DANIEL & TANA YARANO	
	KRALING FAMILY LIMITED	
010-4355-66-000	PARTNERSHIP	
040 4055 05 000	MOTTO REVOCABLE TRUST	
010-4355-65-000	AGREEMENT	
010-4355-64-000	BRADLEY C & SHANNON L O'MALLEY	
010-4355-63-000	STEVEN W & ALYCE V TRACEY	
010-4355-62-000	IVERS REVOCABLE GRANTOR TRUST	050005514444005514004515
010-4355-60-000	GEORGE E WILLIAMS MARITAL TRUST	GEORGE E WILLIAMS REVOCABLE TRUST
010-4355-59-000	TODD T & LISA A GORDON	11.001
	MICHAEL A & NANCY K MC DONALD	
010-4355-58-000	WILLIAM R & VALETTA E SCHAULS	
010-4355-57-000	JOINT REVOCABLE TRUST	
010-4355-56-000	BRUCE & SHERRY M AKINS	
010-4355-55-000	JOHN H & BARBARA J MC KAY	
010-4355-54-000	GARY D & LINDA J TESMER	
010-4355-54-000	ROBERT F VANNEY REVOCABLE	KAREN A VANNEY REVOCABLE
010-4355-53-000	TRUST	TRUST
010-4355-52-000	BRIAN B & JEAN M KRAMBEER	111001
010-4355-51-000	NOT AVAILABLE	NOT AVAILABLE
010-4355-50-000	DAVID A & JULIE M MYERS	THE TANK THE TELE
010-4355-49-000	RONALD J & CATHY R SAMS	
010-4355-48-000	MICHAEL J & NANCY J SPAK	
010-4355-47-000	RICHARD R & DEBRA S MORRIS	
010-4355-47-000	PATRICIA M CLEVELAND	
010-2700-02-144	DECLARATION OF TRUST	
010-4355-61-000	COTTON TRUST	
010-4533-01-000	THOMAS L HOLLING TRUSTEE	
010-1500-48-000	THOMAS L HOLLING TRUSTEE	
010-1500-39-000	KENNETH M & DEANNA R ROEN	
010-1500-38-000	REVOCABLE TRUST	
010-1500-27-011	MICHAEL L HOLLING	
010-1500-27-033	JOHN MOYLE	MARY KOCINA
010-1300-21-033	JONATHAN C & SUSAN M SLEIK	WARTROOMA
010-1500-27-001	TRUSTEES	
	JONATHAN C & SUSAN M SLEIK	
010-1500-26-000	TRUSTEES	
010-1500-30-000	ALICE A CURTIS TRUST	
010-1500-23-000	VICKI D SANS REVOCABLE TRUST	
010-1500-31-000	VICKI D SANS REVOCABLE TRUST	
010-1500-24-000	JON R & NANCY PUNDYK	
010-1500-15-000	JON R & NANCY D PUNDYK	
010-1500-18-000	FIRST TRUST CO OF ST PAUL	
		1

		T
010-1500-17-000	J J MC NEELY	ANNEGAMORION
010-1500-14-000	DOROTHY SLOCUM	ANNE S MORTON
010-1500-06-000	JOHN F BOLLES	
010-1500-06-001	JOHN F BOLLES	0.150.4.0.00.151.
010-1500-05-000	LESLIE B COHEN	SHERYL R COHEN
010-1500-10-000	LYNNE L DREBIN TRUSTEE	
010-1500-07-001	GATHERING PLACE RESORT LLC	
010-1500-03-000	GATHERING PLACE RESORT LLC	
010-1500-07-000	ISLAND OF HAPPY DAYS PROPERTIES INC	
010-1000-31-000	PINES AT THE LAKE LLC	
010-1000-31-000	BARBARA J & STEARNS W WOOD JR	
010-1000-29-000	TIMOTHY J & PATRICIA A SWEENEY	
010-1000-28-000		
	ALAN B & PATRICIA L LILLYBLAD	
010-4112-39-000	ALAN B & PATRICIA L LILLYBLAD  ALAN B & PATRICIA L LILLYBLAD	
010-1000-26-000		
010-4112-38-000	ALAN B & PATRICIA L LILLYBLAD	
010-4112-37-000	DANA P & SHEILA S WELLS	
010-4112-29-000	SLEIK NORDHUS TRUST OF 2000	
010-4112-28-000	SLEIK NORDHUS TRUST OF 2000	
010-4112-27-000	MICHAEL J & DEBRA L GIANOLI	
010-4112-26-000	JUNE EHRICH	
010-4112-25-000	RICHARD E KUULA	
010-4112-24-000	BRIAN A WALDVOGEL	WILLIAM E & KATHLEEN M WALDVOGEL (LE)
010-4112-23-000	RICHARD E & NANCY O DERAUF	
		TERRY D ENGLER REVOCABLE
010-4112-22-000	SCOT W & NICOLE B ENGLER	TRUST
010-1000-24-000	JEROME L & SHEILA J ESTREEN	
010-1000-19-000	STEVEN J & KRISTINE L BIECHLER	
010-1000-20-000	DANIEL J & JANICE L SCHULER	
010-1000-22-000	TONI A DU FOUR LIVING TRUST	
010-1000-18-000	BRETT M & HEATHER P BOYUM	
010-1000-10-000	DELORES BRAAS TRUST	
010-1000-11-000	KIRK B & DENISE L COLWELL	
010-1000-13-010	WILLIAM J SHAFFER	
010-1000-13-000	RONALD M RICHLICK	
010-1000-07-000	ROBERT G & BETTY JEAN MC QUEEN REVOCABLE LIVING TRUST	
010-1000-07-000		
010-1000-05-000	GERARD & ROSALIE A KOEHN ERIC J & IRINA BROWN	
010-1000-08-000	BARRON COUNTY	
010-1000-03-000	KAREN J MILLER	
010-1000-02-000	EDWARD T BARKER	TIMOTHY BARKER
		TIMOTHY BARKER TIMOTHY BARKER
010-0300-37-000 010-0300-39-000	EDWARD T BARKER KNOLLWOOD LLC	THIVIOTITI DARRER
010-0300-39-000	BERNARD & JACQUELINE KENNEN	
010-0300-43-000	TRUST	
010-0300-45-000	WAYNE E & COLLEEN A BARCUS	
010-0300-32-000	WAYNE E & COLLEEN A BARCUS	
3.0 3000 32 000		1

010-0300-30-000	MARDELL L KINER REVOCABLE TRUST	
010-0300-31-000	F THOMAS HEBERLEIN	
040 0200 20 000	NONEXEMPT MARITAL TRUST UA	
010-0300-28-000	CHARLIE POOCH IV TRUST NONEXEMPT MARITAL TRUST UA	
010-0300-27-001	CHARLIE POOCH IV TRUST	
010-0300-27-001	NONEXEMPT MARITAL TRUST UA	
040 0200 26 000		
010-0300-26-000	CHARLIE POOCH IV TRUST NONEXEMPT MARITAL TRUST UA	
010-0300-28-022	CHARLIE POOCH IV TRUST	
010-0300-26-022	NONEXEMPT MARITAL TRUST UA	
010-0300-28-011	CHARLIE POOCH IV TRUST	
010-0300-20-011	NONEXEMPT MARITAL TRUST UA	
010-0300-22-000	CHARLIE POOCH IV TRUST	
010-0300-22-000	WALLACE E WINTER TRUST	
010-0300-19-000	AGREEMENT	
010-0300-20-000	SCOOTER T VINCENT LLC	
010-0300-18-011	DANIEL & JANET M JANSEN	
010-0300-18-022	LOUIS W & AMY K OKEY	
040 4055 40 000	JAMES E & SHIRLEY S SAMLASKA CO-	
010-4355-46-000	TRUSTEES	
010-4355-44-000	GERALD F & BECKY J WOELFEL	
	H GEOFFREY & KATHLEEN A	
010-4355-43-000	PETERSON	
010-4355-42-000	STEVEN M & HEATHER S LACKE	
	MC INTOSH FAMILY GENERATION	
010-4355-41-000	SKIPPING TRUST AGREEMENT	
040 4055 40 000	MC INTOSH FAMILY GENERATION	
010-4355-40-000	SKIPPING TRUST AGREEMENT	
040 4255 20 000	RONALD J & DOROTHY DROUT	
010-4355-39-000	TRUSTEES	
040 4255 20 000	TRUST AGREEMENT OF BOYD AND	
010-4355-38-000	ANN MCEWEN	
010-4355-37-000	FREDERICK T & BARBARA J LORING	
010-4355-36-000	BONNIE C MICHIE	
010-1500-28-000	ALICE A CURTIS TRUST	
010-4355-35-000	JAMES J & CYNTHIA L SCOTT	
010-4355-33-000	MICHAEL A & KATHY M KRIZAN	
010-4355-32-000	MICHAEL A JOHNSON	
010-4355-31-000	PHILIP K & PATRICIA J WADKINS	
010-4355-30-000	LOCH LOMOND BEACH CLUB INC	
010-4355-29-000	LOCH LOMOND BEACH CLUB INC	
010-4471-48-000	LOCH LOMOND BEACH CLUB INC	
	PAMELA S NEAL REVOCABLE TRUST	
010-1500-19-000		
010-4471-47-000	LOCH LOMOND BEACH CLUB INC	
010-4471-46-000	MARY KAYE KRAMER TRUSTEE	
010-4471-45-000	NANCY L WILBUR	
010-1500-20-000	FIRST TRUST CO OF ST PAUL	
010-4471-44-000	C KENT & LORETTA A MENG	
010-4471-43-000	STEPHEN DAHLEN	KAREN DAHLEN JOHNSON
010-4471-41-000	ERNEST POLICHNIA JR	
2.2 11 000		

040 4474 54 000	TOWN OF CEDAR LAKE	
010-4471-51-000	TOWN OF CEDAR LAKE	
010-4471-40-000	DAVID A & MARY H HELE	
010-4471-39-000	DAVID A & MARY H HELE	
010-4471-38-000	EDWARD R & CHRISTINE L   RICHARDSON	
010-4471-37-000	CEDAR GLEN DEVELOPMENT LLC	
010-4471-36-000	PAUL J & MARION S PAGENKOPF	
010-4471-50-000	TOWN OF CEDAR LAKE	
010-4471-33-000	ROBERT C & RHODA M PERKINS	
010-4471-33-000		
	JAMES S & KAREN WOMACK ROBERT C & RHODA M PERKINS	
010-4471-34-000		
010-4471-35-000	BOYD A & CYNTHIA J BERANEK	
010-4471-31-000	GERALD G & JANICE M KWOSEK	
010-4471-30-000	NORMAN J & JEAN M JASTRAM	
010-4471-29-000	TODD A & HEATHER L PECHA	
010-4471-28-000	TODD A & HEATHER L PECHA	
010-4471-27-000	WHEELER REVOCABLE TRUST	
010-4471-26-000	WHEELER REVOCABLE TRUST	
010-4471-25-000	WHEELER REVOCABLE TRUST	
010-4471-24-000	HENRY H FEIKEMA REVOCABLE LIVING TRUST	
010-4471-23-000	JAY A & MARY V KOSTERS	
010-4471-22-000	BRUCE S & SHARON K VOLKMAN	
010-4471-20-000	PAUL O JOHNSON	
010-4471-19-000	DONALD A & JANICE L ERICKSON	
010-4471-18-000	SANDRA L STEPHEN	
010-4471-17-000	SANDRA L STEPHEN	SANDRA L WALTON
010-4471-16-000	ZACHARY J & TERRI L BOHL	
010-4471-15-000	ZACHARY J & TERRI L BOHL	
010-4471-49-000	TOWN OF CEDAR LAKE	
	RAYMOND C&DIANNE K BERG	
010-4471-14-000	BUXTON	
010-4471-13-000	DONALD W & MAUREEN A HUGHES TRUSTEES	
010-4471-12-000	PAUL J & MARY T RINZEL	
010 7711 12-000	CONRAD E & KRISTINE K EASTWOLD	
010-4471-11-000	IRREVOCABLE FAMILY TRUST	
010-4471-10-000	LOUISE MASON REVOCABLE TRUST	
	MARVIN J SCHAEFFER SURVIVORS	
010-4471-09-000	TRUST	
040 4474 55 555	KEITH A & VIVIAN M RILEY CO-	
010-4471-08-000	TRUSTEES	
010-4471-07-000	JAMES G & CLAUDIA J SPRINGER	
010-4471-06-000	ROGER S & ELLEN K ELLIOTT	
010-4471-05-000	DONALD G & SANDRA M ENGLER	
010-4471-04-000	LOREN & KARI SANDBERG	
010 4474 02 000	BRENT J & MARY A WELCH JOINT	
010-4471-03-000	REVOCABLE TRUST OF 1997	
010-4310-13-000	LYNN R GORDON	
010-4310-12-000	LYNN R GORDON	

010-4310-11-000	PHILIP JOHN & MARY K DAHLBERG III	
010 4310 11 000	THEIR SOTING WIART IN BALLEBERG III	JOHN C DENNISON REVOCABLE
010-4310-10-000	RALPH G DENNISON	DECLARATION OF TRUST
010-4310-08-000	GARY R BURCH	
010-4310-07-000	MARK J & CHRISTINE R BERGERON	
010-4310-06-000	DENNIS L & PATTI J SUDA	
010-4310-05-000	M DOROTHY HILL	
010-4310-04-000	M DOROTHY HILL	
	CVIKOTAS RED CEDAR LAKE LEGACY	
010-4310-03-000	LLC	
010-1100-22-000	DONNA JO WORKMAN	LINDA G HERMAN
010-1100-23-000	JACOB LAWRENTZ	SERA LAWRENTZ
010-1100-24-000	COREY & EMILY SHEPLEE	
010-1100-16-000	TAG ON RED CEDAR LAKE TRUST	
010-1100-20-000	GENE E MELTON	
010-1100-21-000	JOHN L & KATHLEEN K NEIS	
010-1100-08-000	STEVEN F & MARY E CONKLIN	
010-1100-07-000	JAMES R & TERESA A BILDERBACK	
010-1100-06-000	LISA A KINOMOTO	
	CREDIT TRUST UNDER ALMA B	
010-1100-12-000	BURGESS REVOCABLE TRUST	
	FAIRWAYS AT TAGALONG	
010-1100-10-000	CONDOMINIUM ASSOC INC	
010-4001-34-000	NOT AVAILABLE	NOT AVAILABLE
010-4001-33-000	LENERS LIVING TRUST	
010-4001-36-000	BARBRA A JACOBS	GORDON J APPLE
010-4001-37-000	BARBRA A JACOBS	GORDON J APPLE
010-4001-38-000	DALE J & SHARON T KAISER	
010-4001-32-000	SCOTT & JACKIE FOLEY	
010-4001-39-000	DENNIS J & MARILYN A MC GRAW	
010-4001-41-000	MARIAN E NEUSER TRUSTEE	
010-4001-42-000	MARIAN E NEUSER TRUSTEE	
	JEROME P & BARBARA L	
010-4001-31-000	VANDERHEYDEN LIVING TRUST	
010-4001 42 000	HOWARD J JR & SUZANNE M	
010-4001-43-000	NEHRING CORWIN J & KRISTIN M LYNCH	
	LOCH LOMOND BEACH CLUB INC	
010-0200-03-000 010-4001-30-000	ANN C GLEICHERT TRUST	
010-4001-27-000	RICHARD & SUSAN TIMM LINDA E ROGGOW REVOCABLE TRUST	
010-4001-26-000	LINDA E ROGGOW REVOCABLE TRUST	
010-4001-25-000	GERALD M & YVONNE A PETERSON	
010-4001-23-000	TRUSTEES	
010-4001-23-000	JOHN S KUPRIS	MARGARET M HAMBURGER
010-4001-21-000	EDWARD J & CONNIE M AIDE	
010-4001-21-000	JAMES H & BEVERLY L SYLVESTRE	
010-4001-20-000	CURTIS J & ANNETTE F STEFFEN	
010-4001-19-000	RONALD L & CORRINE K ZELLER	
010-4001-17-000	JOHN E & KIMBERLY L WILL	
010-4001-10-000	JOI IIN E & NIMBERLT L WILL	

010-4001-15-000	RUNAE D ANDERSON MALONEY	
010-4001-14-000	MELVIN G LANDWEHR	
010-4001-13-000	RANDALL G & SUSAN J MOLIN	
010-4001-12-000	RANDALL G & SUSAN J MOLIN	
010-4001-11-000	PAUL E RICE	RHONDA L DONNAY-RICE
010-4001-10-000	TIMOTHY J & RICHELLE J SEIBEL	
010-4001-09-000	LARY R & ANNA M BOESE	
010-4001-08-000	CHARLES L & KATHRYN M KOTOVIC	
010-4001-07-000	CHARLES L & KATHRYN M KOTOVIC	
010-4001-05-000	WILLIAM H & PATTI J HEIDEMAN	
010-4001-03-000	WILLIAM & JOYCE LAMBRECHT	
010-4001-04-000	BARRON COUNTY	
	JUDITH A BRIERTON REVOCABLE	
010-4538-20-000	TRUST	
010-4538-19-000	LAWRENCE A KOPRAS TRUST	
010-4001-02-000	JAMES R & KAREN ANN	
010-4001-02-000	MUCKERHEIDE TRUST HARVEY J & SANDRA A NASTROM	
010-4538-18-000	TRUSTEES	
1.0 .000 10 000	JAMES EDWARD & SHARON L	
010-4538-21-000	PLOCIENIK	
010-4538-17-000	KERNON J BAST	DONALDA J SPEER BAST
010-4156-30-000	JAMES F BOESEN	
010-4156-29-000	WOK ENTERPRISES	
010-4156-28-000	JOHN S & PATRICIA R WITHERS	
010-4538-22-000	KEITH S & ARLINE A EMMONS	
010-4538-54-000	LOCH LOMOND BEACH CLUB INC	
010-4156-27-000	JOHN T & LAURA E MELBERG (LE)	KRIS J MELBERG
010-4156-26-000	JOHN T & LAURA E MELBERG (LE)	KRIS J MELBERG
010-4538-16-000	STEPHEN C & NANETTE G HOKANSON	BRADLEY E & ANNA L SKAR
010-4538-23-000	KEITH S & ARLINE A EMMONS	
010-4538-15-000	PAUL R & SHARI E HANSEN	
010-4156-24-000	BRUCE F & JOLANTA BASTY	
010-4538-14-000	KATHLEEN M TALBOT	
010-4156-22-000	DAVID H & SHARON M DHEIN (LE)	JILL MINETTE-STACEY
	GERALD J & JANE A JOHNSON	
010-4538-24-000	REVOCABLE TRUST	
010-4538-13-000	KATHLEEN M TALBOT	
010-4156-21-000	DAVID J & KRISTINE K VOLLER	
010-4538-11-000	PAUL B & DELORES J BLAESER	
010-4156-19-000	DALE F & CAROLE J CRISLER	
040 4400 00 040	FAIRWAYS AT TAGALONG	
010-1100-02-010	CONDOMINIUM ASSOCIATION INC ARNOLD R & VIRGINIA A BERTELSEN	
010-0300-18-000	TRUST	
010-0300-15-000	MARSHALL W & ANNE B NELSON	
010-0300-15-000	JMM PROPERTIES LLC	
010-0300-03-000		
	JOINT REVOCABLE TRUST	
010-4538-25-000	AGREEMENT	
010-4538-25-000		

010-4156-17-000	LAWRENCE J & SANDRA A ANTCZAK	
010-4538-26-000	STEPHEN G & LINDA F FORTELKA	
010-4538-09-000	SANDRA IVERSON	
010-4538-27-000	TIMOTHY J PETERSEN	PATRICIA ANN PETERSEN
	PATRICIA L & MERLIN T F JOHNSON	
010-4538-28-000	TRUST AGREEMENT	
010-4538-08-000	CARL A & JULIE K EICHTEN	
010-4538-29-000	ROGER W & CHERI O GROTH	
010-4156-14-000	DOUGLAS E & MARGARET J HIPPLE	
010-4538-30-000	BRETT L & CAROLYN J GARDNER	
010-4538-07-000	KENNETH M & JEANNE E DAHLBY	
010-4538-31-000	RICHARD L & KAREN M KUULA	
010-4156-09-000	ARNOLD H & CORALIE K NOMANN	
010-4538-32-000	RICHARD L & KAREN M KUULA	
010-4156-08-000	GERALD S & LINDA L LEIGHT	
010-4538-33-000	JAMES F BROMLEY	SHARON ANN GARY
010-4538-05-000	ROBERT P PEARSON FAMILY TRUST	
010-0300-08-000	A ROY SALTOU TRUSTEE	
010-0300-09-000	JAMES G & PAMELA ANN CROFF JR	
010-4538-34-000	JOHN M & MARGARET A PAGE	
010-0300-10-000	TODD G SNELL	JULIA A GAROFALO-SNELL
010-0300-11-000	LYNNE P HIGGINS	
010-0300-07-000	SONJA M MECHURA	
010-0300-06-000	PAUL D & SUSAN K JOHNSTON	
010-0300-12-000	JAMES A & CAROL A DE YOUNG	
010-0300-02-000	JAMES W & SHARON ANN GARY	
010-0300-03-000	ROBERT W & JENIFER P PETERSON	